

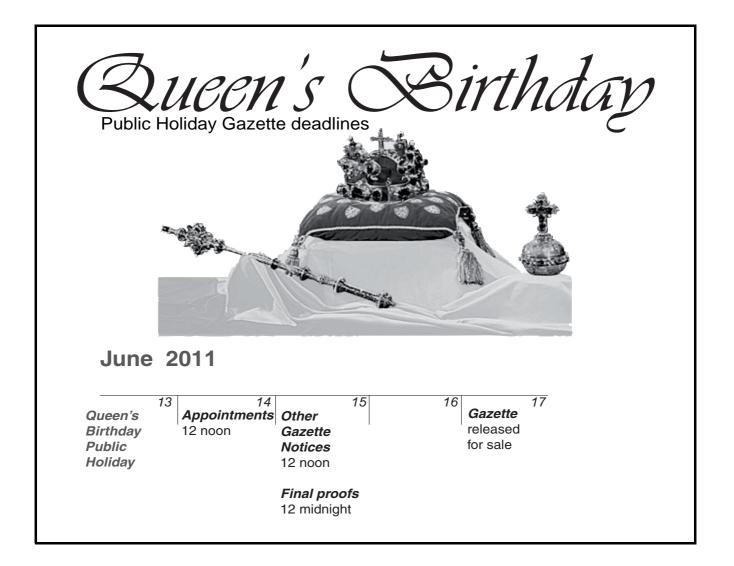
PP 451207100087

PUBLISHED BY AUTHORITY

ISSN 0155-9370

Vol. 357]

FRIDAY 6 MAY 2011





Extraordinary

PP 451207100087

PUBLISHED BY AUTHORITY

ISSN 0155-9370

Vol. 356]

FRIDAY 29 APRIL 2011

[NO. 108

Disaster Management Act 2003

NOTIFICATION OF THE ENDING OF A DISASTER SITUATION

Department of Community Safety Brisbane, 29 April 2011

Notice is given under section 68(3) of the *Disaster Management Act 2003* that the Acting Minister for Police, Corrective Services and Emergency Services ended the Disaster Situation for the Disaster District of Roma at 12.00pm on 28 April 2011.

> Hon Geoff Wilson MP Acting Minister for Police, Corrective Services and Emergency Services

© The State of Queensland (SDS Publications) 2011

Copyright protects this publication. Except for purposes permitted by the Copyright Act, reproduction by whatever means is prohibited without the prior written permission of SDS Publications. Inquiries should be addressed to SDS Publications, Gazette Advertising, PO Box 5506, Brendale QLD 4500.



Extraordinary

PP 451207100087

PUBLISHED BY AUTHORITY

ISSN 0155-9370

Vol. 356

FRIDAY 29 APRIL 2011

[NO. 109

Queensland



Constitution of Queensland 2001 PROCLAMATION

I, PAUL de JERSEY, Chief Justice of Queensland, acting under section 41 of the *Constitution of Queensland 2001*, having previously taken the prescribed oaths, have today assumed the administration of the government of the State as Acting Governor because Her Excellency Penelope Wensley, Governor, is absent from the State.

[L.S.] PAUL de JERSEY *Acting Governor*

Signed and sealed on 28 April 2011.

By Command

Anna Bligh

God Save the Queen

ENDNOTES

- 1. Made by the Acting Governor on 28 April 2011.
- 2. Published in an Extraordinary Government Gazette on 29 April 2011.
- 3. The administering agency is the Department of the Premier and Cabinet.

© The State of Queensland (SDS Publications) 2011

Copyright protects this publication. Except for purposes permitted by the Copyright Act, reproduction by whatever means is prohibited without the prior written permission of SDS Publications. Inquiries should be addressed to SDS Publications, Gazette Advertising, PO Box 5506, Brendale QLD 4500.



Extraordinary

PP 451207100087

PUBLISHED BY AUTHORITY

ISSN 0155-9370

Vol. 357]

TUESDAY 3 MAY 2011

[NO. 1

Sustainable Planning Act 2009 and Statutory Instruments Act 1992

TEMPORARY STATE PLANNING POLICY: PROTECTING WETLANDS OF HIGH ECOLOGICAL SIGNIFICANCE IN GREAT BARRIER REEF CATCHMENTS

The Temporary State Planning Policy 1/11: Protecting Wetlands of High Ecological Significance in Great Barrier Reef Catchments (SPP 1/11) will commence on 3 May 2011. This State planning policy replaces the Temporary State Planning Policy 1/10: Protecting Wetlands of High Ecological Significance in Great Barrier Reef Catchments (SPP 1/10). The remake of SPP 1/10 was necessary to allow sufficient time for persons affected by the recent extreme weather conditions to provide comment on the Draft State Planning Policy: Protecting Wetlands of High Ecological Significance in Great Barrier Reef Catchments. The draft policy was released in December 2010 to seek submissions on a final State planning policy. SPP 1/11 will continue to apply to wetlands of high ecological significance within the Great Barrier Reef catchments only, from the Daintree River catchment to Baffle Creek catchment, whilst submissions are considered.

The Queensland Government, through the Department of Environment and Resource Management (DERM) and the Department of Local Government and Planning, is committed to protecting the Great Barrier Reef. Wetlands in river basins and catchments that flow into the reef lagoon play a significant role in reducing pollution and sediment that can damage reef ecosystems.

SPP 1/11 focuses on managing high impact earthworks that change the way water flows in and out of these wetlands. These earthworks can include filling or draining wetlands, or constructing levees, bunds or dams.

SPP 1/11 will apply for up to 12 months from the release date.

For a copy of SPP 1/11 and maps showing the wetlands to be protected, visit the DERM website at **www.derm.qld.gov.au**. Alternatively, contact DERM on 1300 130 372 or email **planning.support@derm.qld.gov.au**.

The Hon. Kate Jones MP Minister for Environment and Resource Management

The Hon. Paul Lucas MP Deputy Premier Attorney-General, Minister for Local Government and Special Minister of State

© The State of Queensland (SDS Publications) 2011

Copyright protects this publication. Except for purposes permitted by the Copyright Act, reproduction by whatever means is prohibited without the prior written permission of SDS Publications. Inquiries should be addressed to SDS Publications, Gazette Advertising, PO Box 5506, Brendale QLD 4500.



Extraordinary

PP 451207101087

PUBLISHED BY AUTHORITY

ISSN 0155-9370

Vol. 357]

TUESDAY 3 MAY 2011

[NO. 2

NOTICE

Premier's Office Brisbane, 3 May 2011

As Premier and Minister for Reconstruction, I notify that, acting under the provisions of the *Constitution of Queensland 2001*, I have appointed the Honourable Annastacia Palaszczuk MP, Minister for Transport and Multicultural Affairs to act as, and to perform all of the functions and exercise all of the powers of, Minister for Main Roads, Fisheries and Marine Infrastructure from 3 May 2011 until the Honourable Craig Andrew Wallace MP returns to duty.

> ANNA BLIGH MP PREMIER AND MINISTER FOR RECONSTRUCTION

© The State of Queensland (SDS Publications) 2011

Copyright protects this publication. Except for purposes permitted by the Copyright Act, reproduction by whatever means is prohibited without the prior written permission of SDS Publications. Inquiries should be addressed to SDS Publications, Gazette Advertising, PO Box 5506, Brendale QLD 4500.



PP 451207100087

PUBLISHED BY AUTHORITY

ISSN 0155-9370

Vol. 357]

THURSDAY 5 MAY 2011

[No. 3



NOTIFICATION OF SUBORDINATE LEGISLATION

Statutory Instruments Act 1992

Notice is given of the making of the subordinate legislation mentioned in Table 1

TABLE 1

SUBORDINATE LEGISLATION BY NUMBER

- No. Subordinate Legislation Empowering Act
- **49 Proclamation commencing remaining provisions** Environmental Protection and Other Acts Amendment Act 2011
- 50 Proclamation commencing certain provisions Environmental Protection and Other Legislation Amendment Act 2011

[5]

TABLE 2

SUBORDINATE LEGISLATION BY EMPOWERING ACT

This table shows affected subordinate legislation

Empowering Act Subordinate Legislation	No.
Environmental Protection and Other Acts Amendment Act 2011	
Proclamation commencing remaining provisions	
Environmental Protection and Other Legislation Amendment Act 2011	
Proclamation commencing certain provisions	

To arrange for subordinate legislation to be sent to the centre for your collection please telephone 131304

A mail service or a subscription service for subordinate legislation is also available from— SDS Publications......Telephone: (07) 3883 8700 PO Box 5506 Brendale, Qld 4500......Facsimile: (07) 3883 8720 Purchase on-line at-<www.bookshop.qld.gov.au>

[©] The State of Queensland (SDS Publications) 2011 Copyright protects this publication. Except for purposes permitted by the Copyright Act, reproduction by whatever means is prohibited without the prior written permission of SDS Publications. Inquiries should be addressed to SDS Publications, Gazette Advertising, PO Box 5506, Brendale QLD 4500.



Queensland Government Gazette ENVIRONMENT AND RESOURCE MANAGEMENT

PP 451207100087

PUBLISHED BY AUTHORITY

ISSN 0155-9370

Vol. 357]

FRIDAY 6 MAY 2011

[NO. 4

Acquisition of Land Act 1967 TAKING OF LAND NOTICE (No 11) 2011

Short title

1. This notice may be cited as the *Taking of Land Notice (No 11)* 2011.

Land taken [s.15 of the Act]

2. The land described in the Schedule is taken by Ergon Energy Corporation Limited (ACN 087 646 062) for Electrical Works purposes and vests in Ergon Energy Corporation Limited (ACN 087 646 062) for an estate in fee simple on and from 6 May 2011.

SCHEDULE Central West Region, Longreach Office Land Taken

Lot 2 on SP232203 (to be registered in the Land Registry), area 4 ha, part of Title Reference 30516238, parish of Saratoga.

ENDNOTES

- 1. Made by the Governor in Council on 5 May 2011.
- 2. Published in the Gazette on 6 May 2011.
- 3. Not required to be laid before the Legislative Assembly.
- 4. The administering agency is the Department of Environment and Resource Management.
- 5. File Reference CBD/033987

Acquisition of Land Act 1967 TAKING OF LAND NOTICE (No 12) 2011

Short title

1. This notice may be cited as the *Taking of Land Notice (No 12)* 2011.

Land taken [s.9(7) of the Act]

2. The land described in the Schedule is taken by Council of the City of Gold Coast for Road purposes and vests in Council of the City of Gold Coast for an estate in fee simple on and from 6 May 2011.

SCHEDULE

South East Region, Gold Coast Office

Land Taken

Lot 13 on SP240812 (to be registered in the Land Registry), area 247 m2, part of Title Reference 15940211, parish of Gilston.

ENDNOTES

- 1. Made by the Governor in Council on 5 May 2011.
- 2. Published in the Gazette on 6 May 2011.
- 3. Not required to be laid before the Legislative Assembly.
- The administering agency is the Department of Environment and Resource Management.
- 5. File Reference CBD/034025

Acquisition of Land Act 1967 TAKING OF LAND NOTICE (No 13) 2011 Short title

1. This notice may be cited as the *Taking of Land Notice (No 13)* 2011.

Land taken [s.9(7) of the Act]

2. The land described in the Schedule is taken by Brisbane City Council for Road purposes and vests in Brisbane City Council for an estate in fee simple on and from 6 May 2011.

SCHEDULE South East Region, Brisbane Office

Land Taken Lot 1 on SP236759 (to be registered in the Land Registry), area

103 m2, part of Title Reference 13348230, parish of Oxley. CBD/033946

Lot 2 on SP236755 (to be registered in the Land Registry), area 313 m2, part of Title Reference 16861042, parish of Oxley.

CBD/033948 Lot 1 on SP236754 (to be registered in the Land Registry), area

600 m2, part of Title Reference 13709181, parish of Oxley. CBD/033949

Lot 1 on SP236753 (to be registered in the Land Registry), area 203 m2, part of Title Reference 12853131, parish of Oxley.

CBD/033950 Lot 2 on SP236757 (to be registered in the Lond Pegist

Lot 2 on SP236757 (to be registered in the Land Registry), area 1080 m2, part of Title Reference 16631021, parish of Oxley.

- CBD/033952 Lot 1 on SP236760 (to be registered in the Land Registry), area
- 214 m2, part of Title Reference 17058176, parish of Oxley. <u>CBD/033953</u>

ENDNOTES

- 1. Made by the Governor in Council on 5 May 2011.
- 2. Published in the Gazette on 6 May 2011.
- 3. Not required to be laid before the Legislative Assembly.
- 4. The administering agency is the Department of Environment and Resource Management.

Acquisition of Land Act 1967 TAKING OF EASEMENT NOTICE (No 07) 2011

Short title

1. This notice may be cited as the *Taking of Easement Notice* (*No 07) 2011*.

Easements taken [s.15 of the Act]

2. The easements described in Schedule 2 are taken by Ergon Energy Corporation Limited (ACN 087 646 062) for Electrical Works purposes and vest in Ergon Energy Corporation Limited

3.

4.

5

6.

(ACN 087 646 062) on and from 6 May 2011.

Rights and obligations3. That the rights and obligations conferred and imposed by each Easement include the matters set out in Schedule 1.

SCHEDULE 1

STATEMENT OF RIGHTS AND OBLIGATIONS DEFINITIONS

- 1. In this Easement:-
 - 1.1 "Acts" means the *Electricity Act 1994* and *Government Owned Corporations Act 1993* and any amendments to them or either of them or any Acts superseding those Acts;
 - 1.2 "Date of this Easement" means the date of the gazette resumption notice;
 - 1.3 "Easement" means the rights obtained from the Owner by Ergon including but not limited to the terms and conditions contained in this Schedule;
 - 1.4 "Easement Land" means that portion of the Owner's land over which this Easement is obtained;
 - 1.5 "Electricity Works" means such works, apparatus, structures and things as Ergon may in its absolute discretion consider appropriate as a means of conveying, transmitting or distributing electricity, telecommunications and other electrical energy in all its forms, including conductors, cables, towers, aerials, poles, foundations, ground anchorages, supports and other associated or appurtenant works. The expression includes the electricity works existing on the Easement Land at the Date of this Easement or constructed on it after that date, and where the context permits it includes a reference to any part of the electricity works;
 - 1.6 "ERGON" means Ergon Energy Corporation Limited ACN 087 646 062 together with its successors and assigns and others authorised by it. Where the context permits, the term includes the servants, agents, employees, workmen, linesmen, contractors of Ergon and other persons authorised by Ergon to exercise its rights under this Easement;
 - 1.7 "Ergon's Land" means Ergon Energy Corporation Limited ACN 087 646 062 together with its successors and assigns and others authorised by it. Where the context permits, the term includes the servants, agents, employees, workmen, linesmen, contractors of Ergon and other persons authorised by Ergon to exercise its rights under this Easement;
 - 1.8 "Owner" means the Registered Proprietor together with its successors, successors in title and assigns. Where the term appears in Clauses 3,4,5,6 and 7 it includes the servants, agents, employees, workmen and contractors of the Owner and other persons authorised by the Owner to use or enter upon the Easement Land;
 - 1.9 "Road" means an access formation or carriage way including any earth works, drainage, culverts, and/or other associated or appurtenant works;
 - 1.10 "Services" means underground drains, pipes, conduits and channels for the passage or conveyance of services including but not limited to water of whatsoever nature or kind through, across, under or above the Easement Land together with manholes, field inlet pits and all other usual or necessary fittings and attachments as may be required from time to time.

ERGON'S RIGHTS

- 2. Ergon is acquiring this Easement in perpetuity to permit Ergon the right to:-
 - 2.1 unrestricted access to pass and repass over the Easement Land at any time by day or by night;
 - 2.2 convey, transmit and distribute electricity, telecommunications and other electrical energy

in all its forms on, from, over, under, across and through the Easement Land by Electricity Works;

- enter upon and traverse the Easement Land, with vehicles, plant and equipment, if necessary, to exercise its rights under this Easement;
- 2.4 construct Electricity Works on, from, over, under, across or through the Easement Land;
- 2.5 construct and maintain a Road on the Easement Land to a standard that ERGON determines;
- 2.6 inspect, maintain, repair, replace or remove the Electricity Works;
- 2.7 clear and keep clear the Easement Land of trees, undergrowth or vegetation or any obstruction in the manner and by the means Ergon considers appropriate;
- 2.8 construct and maintain on the Easement Land such tracks, roads, gates, fences and other structures and works as Ergon considers necessary;
- 2.9 enter upon and traverse the Easement Land for the purposes of preventing or rectifying any infringement by the Owner of Ergon's rights under this Easement; and
- 2.10 Ergon may in connection with its use and enjoyment of this Easement, exercise such of its rights, powers, discretion and functions under the Acts, or any other Act or at law as it sees fit.

ERGON'S OBLIGATIONS TO THE OWNER

- ERGON will, in exercising its rights pursuant to this Easement:-
 - 3.1 cause as little inconvenience to the Owner as possible;
 - 3.2 act reasonably.

ERGON WILL COMPLY WITH SAFETY LAWS

- 4.1 Ergon will so far as it is lawfully bound to do comply with all laws regarding the exercise of its rights under this Easement and the safety of persons to use the Easement Land;
 - 4.2 Ergon will not be liable for:-
 - (a) the negligent acts or omissions of the Owner; or
 - (b) the acts or omissions of the Owner that are a breach of this Easement or of the law.
 - 4.3 Ergon indemnifies the Owner against all actions, suits, proceedings, claims, demands, costs, losses, damages and expenses arising out of or in respect of any act or omission of Ergon in the use or attempted use of this easement and the Easement Land by Ergon, except where such actions, suits, proceedings, claims, demands, costs, losses, damages or expenses arise as a result of any negligent act or omission of the Owner, breach of this Easement or of the law.

THINGS THE OWNER MUST NOT DO

The Owner must not:-

- 5.1 interfere with or obstruct Ergon in the exercise or enjoyment of its rights and powers under this Easement;
- 5.2 interfere with, damage or place at risk the Electricity Works, Road or Services, plant, equipment, tools or materials of Ergon on the Easement Land.

THINGS THE OWNER MAY ONLY DO IF ERGON CONSENTS

- The Owner must not, after the Date of this Easement, without first obtaining the written consent of Ergon:-
 - 6.1 erect or place any buildings or structures or make any additions or alterations to any buildings or structures on the Easement Land;
 - 6.2 erect any fence that is higher than three (3) metres on the Easement Land;
 - 6.3 place or stockpile fill, soil, sand, gravel or other substance or construct any roads, dam walls or other earthworks or carry out any works or do anything whatsoever on the Easement Land which

would reduce the clearance from ground level of the conductors or transmission lines below the minimum statutory clearance required from time to time for the voltage class of the transmission line on the Easement Land;

- 6.4 cause or allow, except in the case of force majeure, the inundation of those parts of the Easement Land where any Roads or Electricity Works is located or erected or is proposed to be located or erected;
- 6.5 lay any metal object, conduit or pipe on, over, under, in or across the Easement Land within five (5) metres of the base of any tower, pole, foundation, ground anchorage or support;
- 6.6 do any act or thing which jeopardises the foundations, ground anchorages, supports, towers or poles, including (without limitation) excavate or remove any soil, sand or gravel within a distance of twenty (20) metres from the base of any tower, pole, foundation, ground anchorage or support on the Easement Land;
- 6.7 grow or permit the growing of sugar cane upon the Easement Land where it is not assigned sugar cane land as at the date hereof;
- 6.8 where the Owner is the holder of a cane production area under the *Sugar Industry Act 1999* over the Easement Land, grow sugar cane within ten (10) metres of any tower base, pole, cable or ground anchorage upon the Easement Land;
- 6.9 plant upon the Easement Land trees or any other vegetation whose height would in any way interfere with the statutory clearance that may exist from time to time;
- 6.10 reside in or permit anyone to reside in or occupy any caravan, mobile home or other temporary accommodation which may be located on the Easement Land, even when the Easement Land is part of a caravan park;

and Ergon will not unreasonably withhold its consent but in granting any consent may impose reasonable conditions.

ÓWŃER MAY USE EASEMENT

7. The Owner may use the Easement Land for any lawful purpose not inconsistent with the terms of this Easement. **SCHEDULE 2**

Central West Region, Longreach Office Easements Taken

Easement B in Lot 1 on SP232203 (to be registered in the Land Registry), area 3860 m2, part of Title Reference 30516238, parish of Saratoga.

Easement A on MX95, area 5752 m2, part of Title Reference 30516238, parish of Saratoga.

ENDNOTES

- 1. Made by the Governor in Council on 5 May 2011.
- 2 Published in the Gazette on 6 May 2011.
- 3. Not required to be laid before the Legislative Assembly.
- 4. The administering agency is the Department of Environment and Resource Management
- 5. File Reference CBD/033987

Acquisition of Land Act 1967 TAKING OF EASEMENT NOTICE (No 08) 2011

Short title

1. This notice may be cited as the *Taking of Easement Notice* (No 08) 2011

Easement taken [s.9 of the Act]

2. The Easement described in Schedule 2 is taken by Rockhampton Regional Council for Drainage purposes and vests in Rockhampton Regional Council on and from 6 May 2011.

Rights and obligations

3. That the rights and obligations conferred and imposed by the Easement include the matters set out in Schedule 1.

SCHEDULE 1

1. INTERPRETATION 1.1 In this Easement -

In this Easement -"Council" means ROCKHAMPTON REGIONAL **COUNCIL** and includes the successors in title of the Council;

"Easement Area" means the area of land affected by the Easement in the lot burdened by the Easement without limitation as to height or depth;

"facility" includes work;

"**jurisdiction of local government**" has the same meaning as the term "jurisdiction of local government" under the *Local Government Act 2009*;

- "Land" means each lot burdened by the Easement;
- "Land Title Act" means the Land Title Act 1994;

"local government" has the same meaning as the term "local government" under the *Local Government Act 2009*;

"Local Government Act" means the Local Government Act 2009;

"local government Act" has the same meaning as the term "local government Act" under the *Local Government Act* 2009;

"**Owner**" means each registered owner of an interest in the Land and the successors in title of each registered owner;

"structure" means anything built or constructed, whether or not attached to land;

"**territorial unit**" has the same meaning as the term "territorial unit" under the *Local Government Act 2009* for a local government;

"Works" means the Council's works at any time constructed, in the course of construction or to be constructed wholly or partly upon, beneath or above the surface of the Easement Area determined by the Council to be necessary for or in connection with the purpose for which this Easement is granted as well as works for the protection and/or support of all such things <u>AND</u> without limiting the generality of the abovementioned includes but is not limited to overland or underground drains, pipes, conduits and channels for the passage or conveyance of rainwater and other lawful discharges through, across or under the Easement Area together with manholes, field inlet pits and all other usual or necessary fittings and attachments including overland drains created by extensive excavation and incision which substantially alter the natural surface levels and contours of the Easement Area.

- 1.2 If any covenant or its application to the Owner, the Easement Area or circumstances shall be or become invalid or unenforceable, the remaining covenants of this Easement are not to be affected and each covenant is to be valid and enforceable to the fullest extent permitted by law.
- 1.3 References to statutes regulations local laws or subordinate local law extend to all statutes regulations local law or subordinate local law amending consolidating or replacing the same.
- 1.4 If the Owner comprises two or more legal entities, their covenants bind them jointly and each of them severally.

2. PURPOSE OF EASEMENT

2.1 The Easement is granted for the Council to use the Easement Area for -

- 2.1.1 Drainage purposes; and
- 2.1.2 Any service, facility or activity of whatever description which the Council has authority to undertake, directly or indirectly in the exercise by the Council of the jurisdiction of local government within its territorial unit under a local government Act or otherwise directly or indirectly referable to the purpose stated at Article 2.1.1.

3. WHAT THE COUNCIL IS ALLOWED TO DO

- 3.1 To enable the Council to fully use the Easement Area for the purpose of this Easement, the Owner must allow the Council at any time without any interruption from the Owner or any occupier of the Land or any part of the Land to do all things upon, beneath or above the surface of the Easement Area at any time determined by the Council to be necessary for or in respect of the Works.
- 3.2 Without limiting the generality of the lastmentioned but by way of example, the Owner or any other occupier of any part of the Land must allow the Council -
 - 3.2.1 to place the Works wholly or partly upon, beneath or above the surface of the Easement Area;

[6 May 2011

- 3.2.2 to construct, operate, test, inspect, cleanse, maintain and repair the Works;
- 3.2.3 to alter, add to, augment, replace, extend or deviate the Works;
- 3.2.4 to dig up the surface and sub-surface or the Easement Area and remove any soil from the Easement Area;
- 3.2.5 to enter upon and remain, pass and repass on and over the Easement Area for all or any of the authorised purposes with or without vehicles, plant and equipment of any description whatsoever;
- 3.2.6 to take down any fencing on the Easement Area;
- 3.2.7 to run and pass water, fluids, stormwater, substances of any description, electric current, electric and gas transmissions, electronic signals and electronic transmissions through, from, to or about the Works or the Easement Area;
- 3.2.8 to clear and keep clear the Easement Area by any means or method and to cut and remove timber, trees and undergrowth from the Easement Area and dispose of the same by any method;
- 3.2.9 to construct and maintain on the Easement Area such access tracks, gates and appurtenant works as the Council shall consider necessary;
- 3.2.10 to do such other matters and things through, across, in or under the Easement Area as are incidental to the proper exercise of the rights conferred under this Easement.
- 3.3 In doing anything allowed in respect of the Easement, the Council is entitled to do those things by its employees, agents and invitees and with or without the use of all necessary motor vehicles, machinery, equipment and implements.
- 3.4 All soil which the Council determines is to be dug up from the Easement Area for or in respect of the Works -
 - 3.4.1 becomes the property of the Council without Council being under any liability whatever to pay any amount to the Owner by way of compensation or otherwise; and
 - 3.4.2 may be removed by the Council from the Easement Area at the cost and expense of the Council.
- 3.5 When an employee, agent or invitee of the Council enters onto and remains on the Easement Area under this Easement for or in respect of the Works and with or without the use of all necessary motor vehicles, machinery, equipment and implements -
 - 3.5.1 the employee, agent or invitee of the Council is able to do so at any time;
 - 3.5.2 the employee, agent or invitee of the Council may do so without any requirement for the Council or the employee or agent or invitee to obtain the further agreement of the Owner and/or any occupier of the Land;
 - 3.5.3 consistent with the nature of the activity undertaken for or in respect of the Works, the Council is to reinstate, replace or restore the Easement Area or that part of the Easement Area to a condition determined by the Council to be appropriate in the then prevailing circumstances and the particular situation.

4. WHAT THE OWNER IS TO DO

- 4.1 To enable the Council to fully use the Easement Area for the purpose of the Works, neither the Owner nor any occupier of the Land or part of the Land is to do or permit to be done anything on or in respect of the Works or the Easement Area which could obstruct or interfere with the Works or the proper and effective use of the Works or the Easement Area by the Council.
- 4.2 Without limiting the generality of the lastmentioned but by way of example, the Owner or any other occupier of any part of the Land is not to -
 - 4.2.1 build or erect any structure on, under or over the Easement Area unless specifically permitted, in writing, by Council;
 - 4.2.2 plant trees or shrubs within the Easement Area or immediately adjacent to the Easement Area and, in the latter case, which could obstruct or interfere with the Works or the proper and effective use of the Works by the Council;
 - 4.2.3 install concrete, bitumen or other pavement or

driveways on the Easement Area or gardens or landscaping involving concrete, brick or other permanent materials;

- 4.2.4 remove or stockpile or permit the removal or stockpiling of any soil, sand, gravel or other substance or material on the Easement Area or construct any roads, paths, dam wall or other earthworks on the Easement Area which would in any way obstruct or interfere with the property and effective use of the Works by the Council;
- 4.2.5 apart from external boundary fences across or along the Easement Area, which are not to be brick or masonry, fence the boundaries of the Easement Area in such a manner that Council's access to the Works could be obstructed or interfered with;
- 4.2.6 where the Works comprise or include a surface drainage channel or flow path, place or allow to be placed in on or adjacent to the Works material which could lessen the depth or alter the path of the channel;
- 4.2.7 erect any fence or other devices across larger gullies within the Easement or on the Easement boundary, or anywhere else within the Easement Area, where such a fence or device could obstruct the overland flow of water within the Easement;
- 4.2.8 alter the ground surface level of the Easement Area to expose Works or reduce or increase the depth of ground between Works and the ground surface level nor place temporary or permanent loads of any description in or on the Easement Area or on land adjacent to the Easement Area which may affect the integrity of the Works;
- 4.2.9 do any act or make any omission which would or might jeopardize or prejudicially affect the safety or reliable working of the Works.
- 4.3 On the written application of the owner, the Council may, at its absolute discretion, grant the Owner in writing a dispensation from compliance with one or more of the Articles specified in Article 4.2 on such terms and conditions as the Council may determine.
- 4.4 If the Owner or any occupier of the Land or part of the Land does or permits to be done anything on or in respect of the Works or the Easement Area which could obstruct or interfere with the Works or the proper and effective use of the Works by the Council, the Owner is to do immediately all things at the cost and expense of the Owner as are necessary to cease the obstruction or interference with the Works or the proper and effective use of the Works by the Council.
- 4.5 If, having failed to comply with Article 4.4, the Owner fails to comply with a notice from Council specifying:
 - 4.5.1 what Council requires the Owner to do to remove the obstruction or stem the interference;
 - 4.5.2 the period within which Council requires the Owner to take that action (which period is to be determined by Council having regard to the nature and extent of the obstruction for interference)

Council may enter the Easement Area and remove the obstruction or stem the interference or otherwise do such acts or things as may be necessary to enforce the Council's rights hereunder.

4. 6 All costs incurred by the Council (including the Council's usual administrative on costs and legal costs calculated on a solicitor and own client basis) in acting under Article 4.5 are a debt due and owing by the Owner to the Council payable by the Owner to the Council on demand.

5. REMOVAL OF FENCING

5.1 To gain access to the Easement Area the Council may pull down or break open any fencing on the Easement Area. However, if livestock are contained within the fenced area, the Council must give reasonable notice to the Owner to enable the Owner to secure the livestock.

6. REINSTATEMENT OF FENCING

6.1 The Council must either:

6.1.1 reinstate all fences other than a fence erected in

1.

contravention of the exercise and performance of any of the rights and liberties of the Council under this Easement; or

- 6.1.2 if the fences are not reinstated, install a gate using materials and employing workmanship which is not less than the quality of the materials and workmanship in the existing fence. The gate installed pursuant to this sub-article becomes the property of the Owner of the fence in which the gate is installed and after installation must be maintained by the Owner.
- 6.2 If sub-article 6.1.2 applies and the gate is lockable, the Council must supply the Owner with a key or other device capable of locking and unlocking the gate when the gate is installed and the owner must not interfere with or change the gates locking device.
- 7. PROPERTY IN WORKS
- 7.1 The Works are and remain the property of the Council notwithstanding any actual or apparent affixing to or placing in the Easement Area. The Council shall be solely responsible for the operation and maintenance of the Works.
- 8. WHO IS RESPONSIBLE FOR MAINTAINING THE EASEMENT AREA
- 8.1 In exercise of the Owner's right to use of the Easement Area (but in a manner not inconsistent with or in any way prejudicing the rights of the Council), the Owner is to keep and maintain the Easement Area.
- 8.2 For clarity, Article 8.1 does not require the Owner to address subsidence, erosion or other adverse effect to the Easement Area resulting from the installation or continuing existence or operation of the Works, all of which shall remain the obligation and responsibility of the Council to remedy.
- 8.3 Nothing herein is to operate or to take effect to relieve or to be deemed to relieve the Owner from the continuing need to comply at all times with the requirements of any local government Act, local law or subordinate local law that may have application to the Land or the Easement Area.
- 8.4 The Council is under no liability pursuant to the *Land Title Act* or otherwise to contribute towards the cost of keeping of the Easement Area in a condition appropriate for enjoyment of the Easement.

9. RESOLUTION OF DISPUTES

- 9.1 Each dispute between the parties concerning this Easement or any issue arising therefrom must firstly be mediated by using the following mediation procedure:-
 - 9.1.1 any party may initiate the procedure by serving a notice ("**mediation notice**") on the other;
 - 9.1.2 the mediation notice must state that a dispute has arisen and identify what the dispute is about;
 - 9.1.3 the parties must appoint a mediator within fourteen (14) days of service of the mediation notice, but if they fail to agree, a mediator must be appointed by the President of the Queensland Law Society Incorporated or any successor of that Society;
 - 9.1.4 the parties must observe the instructions of the mediator about the conduct of the mediation;
 - 9.1.5 if the dispute is not settled in thirty (30) days after the mediator is appointed, the mediation ceases.
 - The parties must share equally the costs of the mediation. SCHEDULE 2

Central West Region, Rockhampton Office Easement Taken

Easement D in Lot 5 on RP604964 on SP243958 (to be registered in the Land Registry), area 40 m2, part of Title Reference 30417151, parish of Yeppoon.

ENDNOTES

- 1. Made by the Governor in Council on 5 May 2011.
- 2 Published in the Gazette on 6 May 2011.
- 3. Not required to be laid before the Legislative Assembly.
- The administering agency is the Department of Environment and Resource Management.
- 5. File Reference CBD/037628

9.2

Acquisition of Land Act 1967 TAKING OF EASEMENT NOTICE (No 09) 2011 Short title

1. This notice may be cited as the *Taking of Easement Notice* (*No 09*) 2011.

Easement taken [s.6 and 9(7) of the Act]

2. The Easement described in Schedule 2 is taken by Queensland Electricity Transmission Corporation Limited ACN 078 849 233 for Electrical Works purposes and purposes incidental thereto and vests in Queensland Electricity Transmission Corporation Limited ACN 078 849 233 on and from 6 May 2011.

Rights and obligations

3. That the rights and obligations conferred and imposed by the Easement include the matters set out in Schedule 1.

SCHEDULE 1 DEFINITIONS

In this Easement:

- 1.1 "Acts" means the *Electricity Act 1994, Electrical Safety Act 2002* and *Government Owned Corporations Act 1993* and any amendments to them or any Acts superseding those Acts.
- 1.2 "Date of this Easement" means the date of the gazette resumption notice.
- 1.3 "Easement" means the rights obtained from the Owner by QETC including but not limited to the terms and conditions contained in this Schedule.
- 1.4 "Easement Land" means that portion of the Owner's land over which this Easement is obtained.
- 1.5 "Electricity Works" means such works, apparatus, structures and things as QETC may in its absolute discretion consider appropriate as a means of conveying or transmitting electricity, telecommunications and other electromagnetic energy in all its forms, including conductors, cables, towers, aerials, poles, foundations, ground anchorages, supports and other associated or appurtenant works. The expression includes the Electricity Works existing on the Easement Land at the Date of this Easement or constructed on it after that date, and where the context permits it includes a reference to any part of the Electricity Works.
- 1.6 "Lessee" has the same meaning as in the *Land Act* 1994.
- 1.7 "Owner" means the Registered Proprietor or the Lessee, as applicable, together with its successors, successors in title and assigns. Where the term appears in Clauses 3, 4, 5, 6 and 8 it includes the servants, agents, employees, workmen and contractors of the Owner and other persons authorised by the Owner to use or enter upon the Easement Land.
- 1.8 "QETC" means the Queensland Electricity Transmission Corporation Limited, together with its successors and assigns and others authorised by it. Where the context permits, the term includes the servants, agents, employees, workmen, linesmen, contractors of QETC and other persons authorised by QETC to exercise its rights under this Easement.
- 1.9 "Registered Proprietor" has the same meaning as in the *Land Title Act 1994*.
- 1.10 "Structure" means any building, improvement, plant, equipment, fixture, fitting, pole, cable, wire, pipe, tower, apparatus or chattel or of any kind whether on, over, in, under, across or through the Easement Land and includes by way of example but is not limited to any dwelling (including any extension or overhang of eaves or guttering), swimming pool, shed, retaining or other wall and lighting.

QETC'S RIGHTS

The QETC is acquiring this Easement to permit QETC the right to:

2.

- 2.1 convey and transmit electricity, telecommunications and other electromagnetic energy in all its forms on, from, over, under and through the Easement Land by Electricity Works;
- 2.2 enter upon and traverse the Easement Land, with vehicles, plant and equipment, if necessary, to exercise its rights under this Easement;
- 2.3 construct Electricity Works on, over, under or through the Easement Land;
- 2.4 inspect, maintain, repair or replace the Electricity Works;
- 2.5 clear the Easement Land of trees, undergrowth or vegetation or any obstruction including soil in the manner and by the means QETC considers appropriate;
- 2.6 construct and maintain on the Easement Land such tracks, roads, gates, fences and other structures and works as QETC considers necessary;
- 2.7 enter upon and traverse the Easement Land for the purposes of preventing or rectifying any infringement by the Owner of QETC's rights under this Easement by the Owner; and

the QETC may in connection with its use and enjoyment of this Easement, exercise such of its rights, powers, discretion and functions under the Acts, or any other Act or at law as it sees fit.

QETC'S OBLIGATIONS TO THE OWNER

- 3. QETC will, in exercising its rights pursuant to this Easement:
 - 3.1 cause as little inconvenience to the Owner as possible; and
 - 3.2 act reasonably.

QETC WILL COMPLY WITH SAFETY LAWS

- 4.1 QETC will comply with all laws regarding the exercise of its rights under this Easement and the safety of persons to use the Easement Land.
 - 4.2 QETC will not be liable for:
 - 4.2.1 the negligent acts or omissions of the Owner; or
 - 4.2.2 the acts or omissions of the Owner that are a breach of this Easement or of the law.

THINGS THE OWNER MUST NOT DO

The Owner must not:

- 5.1 interfere with, damage or place at risk the Electricity Works or plant, equipment, tools or material of QETC on or near the Easement Land;
- 5.2 interfere with or obstruct QETC in the exercise or enjoyment of its rights and powers under this Easement; or
- 5.3 grow sugarcane within ten (10) metres of any tower, base or pole upon the Easement Land.

THINGS THE OWNER MAY ONLY DO IF QETC CONSENTS

- 6. The Owner must not, or consent to allow another party to, after the Date of this Easement, without first obtaining the written consent of QETC:
 - 6.1 erect or place any Structure or make any additions or alterations to any Structure on the Easement Land;
 - 6.2 erect any fence that is higher than three (3) metres on the Easement Land;
 - 6.3 place fill or other substance or carry out any works or do anything whatsoever on the Easement Land which would reduce the clearance from ground level of the conductors or transmission lines below the minimum statutory clearance required from time to time for the voltage class of the transmission line on the Easement Land;
 - 6.4 cause or allow, except in the case of force majeure, the inundation of those parts of the Easement Land where any Electricity Works are erected or located or are proposed to be erected or located;
 - 6.5 lay any metal conduit or pipe within five (5)

metres of the base of any tower, pole, foundation, ground anchorage or other means of support on the Easement Land;

- 6.6 do any act or thing which jeopardises the foundations, ground anchorages, supports, the towers or poles, including (without limitation) excavate or remove any soil, sand or gravel within a distance of twenty (20) metres from the base of any tower, pole, foundation, ground anchorage or support on the Easement Land;
- 6.7 grow sugar cane on the Easement Land except:
 - 6.7.1 where the Owner is a holder of a valid cane supply contract under the *Sugar Industry Act 1999* as at the Date of this Easement; and
 - 6.7.2 the Owner grows sugar cane in accordance with clause 5.3 above;
- 6.8 plant or grow upon the Easement Land trees whose size or height would in any way interfere with the statutory clearance that may exist from time to time; or
- 6.9 reside in or permit anyone to reside in or occupy any Structure, caravan, or other accommodation (including temporary accommodation) which may be located on the Easement Land,
- and QETC will not unreasonably withhold its consent but in granting any consent may impose reasonable conditions. **OWNER MAY USE EASEMENT**
- 7. The Owner may use the Easement Land for any lawful purpose not inconsistent with the terms of this Easement.

THINGS QETC MAY DO IF THE OWNER IS IN BREACH

- 8.1 In the event of any breach by the Owner of the terms of Clauses 5 and 6, QETC may in its absolute discretion give notice to the Owner to rectify the breach which may include the demolition or removal of all, or any part of, a Structure; and
 - 8.2 If after 30 days, the Owner has not rectified the breach, then QETC may rectify the breach which may include:
 - 8.2.1 the demolition and/or removal of a Structure or any part thereof upon the Easement Land; or
 - 8.2.2 mitigation or remedial work to restore the safety of the Electricity Works

without liability to the Owner for reinstatement, restitution, damages, compensation or otherwise.

- 8.3 Notwithstanding anything contained in Clauses 8.1 or 8.2, in the case of an emergency, QETC may enter the Easement Land to remedy a defect, eliminate an actual or potential danger or remove a Structure or any part thereof that is affecting, or may affect, the safety of Electricity Works or continuity of supply without giving notice.
- 8.4 If QETC acts under clause 8.3, it must give the notice, if not already given, mentioned in clause 8.1 as soon as practicable.
- 8.5 Any costs incurred by QETC in relation to either Clauses 8.2 or 8.3, or both, may be recovered from the Owner.

INDEMNITY

QETC indemnifies the Owner against all actions, suits, proceedings, demands, costs, losses, damages and expenses arising out of or in respect of any act or omission of QETC in the use or attempted use of the Easement Land by QETC, except where such actions, suits, proceedings, claims, demands, costs, losses, damages or expenses arise as a result of any negligent act or omission of the Owner, breach of this Easement or of the law.

PUBLIC RISK

10. QETC will effect and keep current a public risk insurance policy in respect of this Easement and the use by QETC of the Easement Land for an amount which QETC considers appropriate to the public liability risk involved but in

4.

5.

9.

8.

any event not less than FIFTY MILLION DOLLARS (\$50,000,000.00).

SCHEDULE 2

North Region, Townsville Office **Easement Taken**

Easement FF in Lot 2 on RP729617 on SP233028 (to be registered in the Land Registry), area 3.981 ha, part of Title Reference 20999057, parish of Cordelia.

ENDNOTES

- Made by the Governor in Council on 5 May 2011. 1.
- 2 Published in the Gazette on 6 May 2011.
- 3. Not required to be laid before the Legislative Assembly.
- 4. The administering agency is the Department of Environment and Resource Management.
- 5 File Reference - CBD/031418

Acquisition of Land Act 1967 TAKING OF EASEMENT NOTICE (No 10) 2011 Short title

1. This notice may be cited as the Taking of Easement Notice (No 10) 2011.

Easements taken [s.6 and 9(7) of the Act]

2. The Easements described in Schedule 2 are taken by Queensland Electricity Transmission Corporation Limited ACN 078 849 233 for Electrical Works purposes and purposes incidental thereto and vest in Queensland Electricity Transmission Corporation Limited ACN 078 849 233 on and from 6 May 2011.

Rights and obligations

3. That the rights and obligations conferred and imposed by each Easement include the matters set out in Schedule 1.

SCHEDULE 1

- DEFINITIONS
- 1. In this Easement:
 - "Acts" means the Electricity Act 1994, Electrical 1.1 Safety Act 2002 and Government Owned Corporations Act 1993 and any amendments to them or any Acts superseding those Acts.
 - "Date of this Easement" means the date of the 1.2
 - gazette resumption notice. "Easement" means the rights obtained from the 1.3 Owner by QETC including but not limited to the terms and conditions contained in this Schedule.
 - 1.4 "Easement Land" means that portion of the Owner's land over which this Easement is obtained.
 - "Electricity Works" means such works, apparatus, 1.5 structures and things as QETC may in its absolute discretion consider appropriate as a means of conveying or transmitting electricity, telecommunications and other electromagnetic energy in all its forms, including conductors, cables, towers, aerials, poles, foundations, ground anchorages, supports and other associated or appurtenant works. The expression includes the Electricity Works existing on the Easement Land at the Date of this Easement or constructed on it after that date, and where the context permits it includes a reference to any part of the Electricity Works.
 - "Lessee" has the same meaning as in the Land Act 1.6 1994
 - 1.7 "Owner" means the Registered Proprietor or the Lessee, as applicable, together with its successors, successors in title and assigns. Where the term appears in Clauses 3, 4, 5, 6 and 8 it includes the servants, agents, employees, workmen and contractors of the Owner and other persons authorised by the Owner to use or enter upon the Easement Land.
 - "QETC" means the Queensland Electricity 1.8 Transmission Corporation Limited, together with its successors and assigns and others authorised by it. Where the context permits, the term includes the servants, agents, employees, workmen, linesmen, contractors of QETC and other persons

authorised by QETC to exercise its rights under this Easement.

- 1.9 "Registered Proprietor" has the same meaning as in the Land Title Act 1994.
- "Structure" means any building, improvement, 1.10 plant, equipment, fixture, fitting, pole, cable, wire, pipe, tower, apparatus or chattel or of any kind whether on, over, in, under, across or through the Easement Land and includes by way of example but is not limited to any dwelling (including any extension or overhang of eaves or guttering), swimming pool, shed, retaining or other wall and lighting

QETC'S RIGHTS

- 2. The QETC is acquiring this Easement to permit QETC the right to:
 - 2.1 convey and transmit electricity, telecommunications and other electromagnetic energy in all its forms on, from, over, under and through the Easement Land by Electricity Works;
 - enter upon and traverse the Easement Land, with 2.2 vehicles, plant and equipment, if necessary, to exercise its rights under this Easement;
 - 2.3 construct Electricity Works on, over, under or through the Easement Land;
 - 2.4 inspect, maintain, repair or replace the Electricity Works;
 - 2.5 clear the Easement Land of trees, undergrowth or vegetation or any obstruction including soil in the manner and by the means QETC considers appropriate:
 - 2.6 construct and maintain on the Easement Land such tracks, roads, gates, fences and other structures and works as QETC considers necessary;
 - 2.7 enter upon and traverse the Easement Land for the purposes of preventing or rectifying any infringement by the Owner of QETC's rights under this Easement by the Owner; and

the QETC may in connection with its use and enjoyment of this Easement, exercise such of its rights, powers, discretion and functions under the Acts, or any other Act or at law as it sees fit.

QETC'S OBLIGATIONS TO THE OWNER

QETC will, in exercising its rights pursuant to this Easement:

- cause as little inconvenience to the Owner as 3.1 possible; and
- 3.2 act reasonably.

3.

4.

5.

6

WILL COMPLY WITH SAFETY LAWS QETC

- 4.1 QETC will comply with all laws regarding the exercise of its rights under this Easement and the safety of persons to use the Easement Land.
- 4.2 QETC will not be liable for:
 - the negligent acts or omissions of the 4.2.1 Owner: or
 - 4.2.2 the acts or omissions of the Owner that are a breach of this Easement or of the law.

THINGS THE OWNER MUST NOT DO

The Owner must not:

- interfere with, damage or place at risk the Electricity 5.1 Works or plant, equipment, tools or material of OETC on or near the Easement Land;
- 5.2 interfere with or obstruct QETC in the exercise or enjoyment of its rights and powers under this Easement: or
- 5.3 grow sugarcane within ten (10) metres of any tower, base or pole upon the Easement Land.

THINGS THE OWNER MAY ONLY DO IF QETC **CONSENTS**

- The Owner must not, or consent to allow another party to, after the Date of this Easement, without first obtaining the written consent of QETC:
 - erect or place any Structure or make any additions 6.1

or alterations to any Structure on the Easement Land;

- 6.2 erect any fence that is higher than three (3) metres on the Easement Land;
- 6.3 place fill or other substance or carry out any works or do anything whatsoever on the Easement Land which would reduce the clearance from ground level of the conductors or transmission lines below the minimum statutory clearance required from time to time for the voltage class of the transmission line on the Easement Land;
- 6.4 cause or allow, except in the case of force majeure, the inundation of those parts of the Easement Land where any Electricity Works are erected or located or are proposed to be erected or located;
- 6.5 lay any metal conduit or pipe within five (5) metres of the base of any tower, pole, foundation, ground anchorage or other means of support on the Easement Land;
- 6.6 do any act or thing which jeopardises the foundations, ground anchorages, supports, the towers or poles, including (without limitation) excavate or remove any soil, sand or gravel within a distance of twenty (20) metres from the base of any tower, pole, foundation, ground anchorage or support on the Easement Land;
- 6.7 grow sugar cane on the Easement Land except:
 - 6.7.1 where the Owner is a holder of a valid cane supply contract under the *Sugar Industry Act 1999* as at the Date of this Easement; and
 - 6.7.2 the Owner grows sugar cane in accordance with clause 5.3 above;
- 6.8 plant or grow upon the Easement Land trees whose size or height would in any way interfere with the statutory clearance that may exist from time to time; or
- 6.9 reside in or permit anyone to reside in or occupy any Structure, caravan, or other accommodation (including temporary accommodation) which may be located on the Easement Land,

and QETC will not unreasonably withhold its consent but in granting any consent may impose reasonable conditions. OWNER MAY USE EASEMENT

- 7. The Owner may use the Easement Land for any lawful purpose not inconsistent with the terms of this Easement.
- **THINGS QETC MAY DO IF THE OWNER IS IN BREACH** 8. 8.1 In the event of any breach by the Owner of the
- 8.1 In the event of any breach by the Owner of the terms of Clauses 5 and 6, QETC may in its absolute discretion give notice to the Owner to rectify the breach which may include the demolition or removal of all, or any part of, a Structure; and
 - 8.2 If after 30 days, the Owner has not rectified the breach, then QETC may rectify the breach which may include:
 - 8.2.1 the demolition and/or removal of a Structure or any part thereof upon the Easement Land; or
 - 8.2.2 mitigation or remedial work to restore the safety of the Electricity Works

without liability to the Owner for reinstatement, restitution, damages, compensation or otherwise.

- 8.3 Notwithstanding anything contained in Clauses 8.1 or 8.2, in the case of an emergency, QETC may enter the Easement Land to remedy a defect, eliminate an actual or potential danger or remove a Structure or any part thereof that is affecting, or may affect, the safety of Electricity Works or continuity of supply without giving notice.
- 8.4 If QETC acts under clause 8.3, it must give the notice, if not already given, mentioned in clause 8.1 as soon as practicable.
- 8.5 Any costs incurred by QETC in relation to either Clauses 8.2 or 8.3, or both, may be recovered from the Owner.

INDEMNITY

9. QETC indemnifies the Owner against all actions, suits, proceedings, demands, costs, losses, damages and expenses arising out of or in respect of any act or omission of QETC in the use or attempted use of the Easement Land by QETC, except where such actions, suits, proceedings, claims, demands, costs, losses, damages or expenses arise as a result of any negligent act or omission of the Owner, breach of this Easement or of the law.

PUBLIC RISK

10. QETC will effect and keep current a public risk insurance policy in respect of this Easement and the use by QETC of the Easement Land for an amount which QETC considers appropriate to the public liability risk involved but in any event not less than <u>FIFTY MILLION DOLLARS</u> (\$50,000,000.00).

SCHEDULE 2

North Region, Townsville Office Easements Taken

Easement F in Lot 1 on SP121468 on SP233063 (to be registered in the Land Registry), area 1.596 ha, part of Title Reference 50348649, parish of Marathon.

Easement G in Lot 2 on SP121468 on SP233063 (to be registered in the Land Registry), area 2.758 ha, part of Title Reference 50348650, parish of Marathon.

ENDNOTES

- 1. Made by the Governor in Council on 5 May 2011.
- 2. Published in the Gazette on 6 May 2011.
 - 3. Not required to be laid before the Legislative Assembly.
 - 4. The administering agency is the Department of Environment and Resource Management.
 - 5. File Reference CBD/031381

Acquisition of Land Act 1967 Native Title Act 1993 (Commonwealth) Native Title (Queensland) Act 1993 TAKING OF NATIVE TITLE RIGHTS AND INTERESTS NOTICE (No 01) 2011

Short title

1. This notice may be cited as the *Taking of Native Title Rights* and *Interests Notice (No 01) 2011.*

Native Title Rights and Interests taken [s.9(7) of the Acquisition of Land Act 1967, s.24MD of the Native Title Act 1993 (Commonwealth) and s.144 of the Native Title (Queensland) Act 1993]

2. The native title rights and interests, if any, in the land and waters described in the Schedule are taken by the State for alienating in fee simple for residential purposes and vest in the State on and from 6 May 2011.

SCHEDULE

Central West Region, Longreach Office

Lot 32 on L35737, area 850 m², being unallocated State land, Title Reference 47031750, parish of Longreach.

ENDNOTES

- 1. Made by the Governor in Council on 5 May 2011.
- 2. Published in the Gazette on 6 May 2011.
- 3. Not required to be laid before the Legislative Assembly.
- 4. The administering agency is the Department of Environment and Resource Management.
- 5. File Reference LAB 11636/4

Acquisition of Land Act 1967 Native Title Act 1993 (Commonwealth) Native Title (Queensland) Act 1993 TAKING OF NATIVE TITLE RIGHTS AND INTERESTS NOTICE (No 02) 2011

Short title

1. This notice may be cited as the *Taking of Native Title Rights* and *Interests Notice (No 02) 2011.*

Native Title Rights and Interests taken [s.9(7) of the Acquisition of Land Act 1967, s.24MD of the Native Title Act 1993 (Commonwealth) and s.144 of the Native Title (Queensland) Act 1993]

2. The native title rights and interests, if any, in the land and waters described in the Schedule are taken by the State for alienating

in fee simple for residential purposes and vest in the State on and from 6 May 2011.

SCHEDULE

Central West Region, Longreach Office

Lots 7, 8, 9 and 10 on T15019, areas 1012 m2, 1012 m2, 1012m2 and 1057 m2 respectively, being unallocated State land, Title References 47031752, 47031753, 47031754 and 47031751 respectively, parish of Tambo.

ENDNOTES

- 1. Made by the Governor in Council on 5 May 2011.
- 2. Published in the Gazette on 6 May 2011.
- 3. Not required to be laid before the Legislative Assembly.
- The administering agency is the Department of Environment and Resource Management.
- 5. File Reference LAB 11636/14

Land Act 1994 OBJECTIONS TO PROPOSED ROAD CLOSURE NOTICE (No 16) 2011

Short title

1. This notice may be cited as the *Objections to Proposed Road Closure Notice (No 16) 2011.*

Application for road closure [s.100 of the Act]

2. Applications have been made for the permanent closure of the roads mentioned in the Schedule.

Objections

3.(1) An objection (in writing) to a proposed road closure mentioned in the Schedule may be lodged with the Regional Service Director, Department of Environment and Resource Management, at the regional office for the region in which the road is situated.

(2) Latest day for lodgement of objections is 16 June 2011.

(3) Any objections received may be viewed by other parties interested in the proposed road closure under the provisions of the *Right* to *Information Act 2009*. If you lodge an objection, please include in your objection letter whether you would like to be consulted if this issue becomes the subject of an access request under the *Right* to *Information Act 2009*.

Plans

4. Inspection of the plans of the proposed road closures may be made at-

- (a) the Department of Environment and Resource Management Offices at Rockhampton, Atherton, Cairns, Townsville, Beenleigh, Ipswich and Toowoomba; and
- (b) the Local Government Offices of Rockhampton Regional, Tablelands Regional, Mount Isa City, Hinchinbrook Shire,

Redland City, Ipswich City and Toowoomba Regional; for a particular plan in that district or that local government area.

SCHEDULE

Central West Region, Rockhampton Office 1 An area of about 1020 m2 being part of Clements Street separating Lot 28 on SP195007 from Lot 32 on RP603512 (parish of Murchison, locality of Parkhurst) and shown as plan of proposed road to be permanently closed on Drawing 10/072/CEN. (2010/003677)

North Region, Atherton Office

***2** Areas totalling about 6453 m2 being part Mackenzie Road intersecting Lot 130 on NR910 (parish of Malanda, locality of Peeramon) and shown as Lots A, B and C on Drawing CNS11/029. (2011/000964)

North Region, Cairns Office

3 An area of about 420 m2 being part of Nineteenth Avenue adjoining Lot 145 on MPH14004 (parish of Norden, locality of Parkside) and shown as Lot A on Drawing CNS11/024. (2011/001398)

North Region, Townsville Office

4 An area of about 9660 m2 being part of Taylor Road adjoining Lots 21 and 22 on CAR124188 (parish of Marathon, locality of Bemerside) and shown as Lot A on Drawing CNS10/097A. (2010/007502)

South East Region, Beenleigh Office

5 An area of about 9750 m2 being part of Mount Cotton Road (parish of Cleveland, locality of Sheldon) and shown as road proposed to be permanently closed on Drawing 11/002. (2010/009524)

South East Region, Ipswich Office

6 An area of about 31 m2 abutting the northern boundary of Lot 1 on RP2687 (parish of Ipswich, locality of Ipswich) and shown as road proposed to be permanently closed on Drawing 11/076. (2011/001804)

South West Region, Toowoomba Office

7 An area of about 13.4 ha adjoining the northern boundary of Lot 28 on DY22 (parish of Weale, localities of Cecil Plains and Grassdale) and shown as proposed permanent road closure on Drawing DD2010_292. (2010/007426)

*The proposed closure of this road is in conjunction with the proposed opening of another road.

ENDNOTES

- 1. Published in the Gazette on 6 May 2011.
- 2. Not required to be laid before the Legislative Assembly.

3. The administering agency is the Department of Environment and Resource Management.

Place Names Act 1994 PLACE NAME PROPOSAL NOTICE (No 06) 2011

Short title

1. This notice may be cited as the *Place Name Proposal Notice (No 06) 2011*.

Notice of Place Name Proposal [s.9 of the Act]

2. Notice is given that Kate Jones, Minister for Environment and Resource Management intends to proceed with a proposal to name the places set out in the Schedule.

Display of plan

3. A plan illustrating the proposal may be viewed at the Department of Environment and Resource Management Business Centre, Nambour Office, 52-64 Currie Street, Nambour and at the Sunshine Coast Regional Council, Eddie De Vere Building, cnr Currie and Bury Streets, Nambour.

Submissions

4. Individual submissions in writing, either in support of or against the proposal, may be sent to the Regional Services Director, South East Region, Nambour Office, Department of Environment and Resource Management, PO Box 573, Nambour Q 4560, within 2 months from the day of this publication.

SCHEDULE						
			Geog. Co-ords		Plan	
Name	Feature	Local Government Area	Lat. S.	Long. E.	No.	Remarks
Mount Combe Creek	Creek	Sunshine Coast Regional	26°34'01"	152°57'15"	QPN1181	New feature
Wappa Falls	Waterfall	Sunshine Coast Regional	26°34'15"	152°55'31"	QPN1181	New feature

ENDNOTES

1. Published in the Gazette on 6 May 2011.

2. Not required to be laid before the Legislative Assembly.

3. The administering agency is the Department of Environment and Resource Management.

4. Datum of Co-ordinates - Geocentric Datum of Australia 94.

5. File Reference - SER/036401.

Acts Interpretation Act 1954 Place Names Act 1994 PLACE NAME DECISION (AMENDMENT) NOTICE (No 07) 2011

Short title

1. This notice may be cited as the Place Name Decision (Amendment) Notice (No 07) 2011.

Notice of Amendment of Place Name Decision [s.24AA of the *Acts Interpretation Act 1954* and s.11 of the *Place Names Act 1994*] 2. Notice is given that the Place Name Decision (Amendment) Notice (No 01) 2009 published in the Gazette on 16 January 2009 at pages 99 - 100 (QPN1104) is amended by omitting the details in the overriding Schedule of the notice, and inserting the details in the Schedule below.

			Geog.	Co-ords		
Name	Feature	Local Government Area	Lat. S.	Long. E	Plan No	Remarks
Amby	Locality	Regional Council of Maranoa	26° 32' 50"	148° 11' 12"	QPN1134	
Baffle West	Locality	Regional Council of Maranoa	25° 35' 44"	148° 37' 44"	QPN1134	
Ballaroo	Locality	Regional Council of Maranoa	27° 06' 52"	148° 37' 20"	QPN1134	
Bargunyah	Locality	Regional Council of Maranoa	27° 14' 32"	147° 25' 34"	QPN1134	
Begonia	Locality	Regional Council of Maranoa	27° 27' 37"	147° 25° 54 148° 16' 27"	QPN1134	
Beilba	Locality	Regional Council of Maranoa	25° 39' 05"	148° 10° 27 148° 51' 00"	QPN1134 QPN1134	
Bindebango	Locality	Regional Council of Maranoa	27° 38' 22"	147° 23' 17"	QPN1134	
Blythdale	Locality	Regional Council of Maranoa	26° 31' 34"	149° 00' 04"	QPN1134	
Bungeworgorai	Locality	Regional Council of Maranoa	26° 28' 41"	148° 36' 41"	QPN1134	
Bungil	Locality	Regional Council of Maranoa	26° 39' 34"	148° 47' 03"	QPN1134	
Bymount	Locality	Regional Council of Maranoa	26° 05' 31"	148° 37' 31"	QPN1134	
Cornwall	Locality	Regional Council of Maranoa	26° 05' 00"	148° 27' 00"	QPN1134	
Dargal Road	Locality	Regional Council of Maranoa	26° 33' 30"	148° 43' 35"	QPN1134	
Dunkeld	Locality	Regional Council of Maranoa	27° 07' 17"	148° 03' 15"	QPN1134	
Durham Downs	Locality	Regional Council of Maranoa	26° 07' 00"	149° 04' 24"	QPN1134	
Eumamurrin	Locality	Regional Council of Maranoa	26° 10' 39"	148° 49' 26"	QPN1134	Boundary change vid
						CHQ022459/478
Eurella	Locality	Regional Council of Maranoa	26° 39' 34"	148° 10' 08"	QPN1134	
Euthulla	Locality	Regional Council of Maranoa	26° 25' 32"	148° 51' 18"	QPN1134	
Forestvale	Locality	Regional Council of Maranoa	25° 59' 25"	147° 53' 00"	QPN1134	
Glenmorgan	Locality	Regional Council of Maranoa	27° 08' 50"	149° 31' 23	QPN1134	Also a locality in
-						Regional Council of
						Western Downs
Gunnewin	Locality	Regional Council of Maranoa	25° 58' 18"	148° 36' 14"	QPN1134	
Highland Plains	Locality	Regional Council of Maranoa	25° 52' 10"	148° 45' 27"	QPN1134	Also a locality in
0		6				Regional Council of
						Toowoomba
Hodgson	Locality	Regional Council of Maranoa	26° 33' 29"	148° 37' 46"	OPN1134	reeneu
Hutton Creek	Locality	Regional Council of Maranoa	25° 41' 07"	148° 25' 36"	QPN1134	Boundary change vid
Iutton Creek	Locality	Regional Council of Maranoa	25 11 07	110 25 50	QUITIN	CHQ022459/477
Injune	Locality	Regional Council of Maranoa	25° 50' 30"	148° 34' 14"	QPN1134	011Q022+33/14/1
Jackson	Locality	Regional Council of Maranoa	26° 38' 42"	149° 38' 23"	QPN1134	
ackson North	Locality	Regional Council of Maranoa	26° 27' 40"	149° 38' 50"	QPN1134	
			26° 43' 53"	149° 38' 30' 149° 34' 20"		
ackson South	Locality	Regional Council of Maranoa	26° 45° 55 26° 06' 23"		QPN1134	
Kilmorey Falls	Locality	Regional Council of Maranoa		148° 11' 57"	QPN1134	
Mitchell	Locality	Regional Council of Maranoa	26° 27' 26"	147° 57' 46"	QPN1134	
Mooga	Locality	Regional Council of Maranoa	26° 20' 14"	149° 00' 49"	QPN1134	Boundary change vid
	T 1.		200 400 500	1 400 001 001	0.00011124	CHQ022459/478
Mount Abundance	Locality	Regional Council of Maranoa	26° 46' 56"	148° 30' 33"	QPN1134	
Mount Bindango	Locality	Regional Council of Maranoa	26° 30' 18"	148° 28' 49"	QPN1134	
Mount Howe	Locality	Regional Council of Maranoa	25° 17' 11"	148° 13' 23"	QPN1134	
Mount Hutton	Locality	Regional Council of Maranoa	25° 54' 32"	148° 20' 48"	QPN1134	
Mount Moffatt	Locality	Regional Council of Maranoa	25° 09' 44"	147° 51' 58"	QPN1134	
Muckadilla	Locality	Regional Council of Maranoa	26° 38' 45"	148° 22' 05"	QPN1134	
Mungallala	Locality	Regional Council of Maranoa	26° 26' 48"	147° 32' 38"	QPN1134	
Mungallala South	Locality	Regional Council of Maranoa	26° 45' 22"	147° 28' 30"	QPN1134	
Noorindoo	Locality	Regional Council of Maranoa	27° 05' 04"	149° 12' 54"	QPN1134	
Oberina	Locality	Regional Council of Maranoa	27° 00' 48"	148° 53' 10"	QPN1134	
Drallo	Locality	Regional Council of Maranoa	26° 17' 21"	148° 30' 43"	QPN1134	
Drange Hill	Locality	Regional Council of Maranoa	26° 29' 29"	148° 47' 24"	QPN1134	
Parknook	Locality	Regional Council of Maranoa	27° 23' 36"	149° 10' 02"	QPN1134	
Pickanjinnie	Locality	Regional Council of Maranoa	26° 26' 30"	149° 06' 10"	QPN1134	
Pony Hills	Locality	Regional Council of Maranoa	25° 53' 23"	149° 57' 42"	QPN1134	
Redford	Locality	Regional Council of Maranoa	25° 51' 48"	148° 37° 42 147° 29' 14"	QPN1134 QPN1134	Also a locality in
	Locality		2.5 51 70	11/ 2/ 17	×111134	Murweh Shire
Roma	Locality	Regional Council of Maranoa	26° 33' 47"	148° 48' 19"	QPN1134	
Simmie	Locality	Regional Council of Maranoa	20° 33° 47 25° 43' 49"		QPN1134 QPN1134	
				148° 36' 22"		
Surat	Locality	Regional Council of Maranoa	27° 09' 17"	149° 03' 53"	QPN1134	
Teelba	Locality	Regional Council of Maranoa	27° 30' 12"	149° 22' 09"	QPN1134	1

QUEENSLAND GOVERNMENT GAZETTE No. 4

Tingun	Locality	Regional Council of Maranoa	26° 46' 00"	148° 54' 30"	QPN1134	Boundary change vide CHQ022459/476
Tyrconnel	Locality	Regional Council of Maranoa	26° 16' 57"	147° 31' 15"	QPN1134	Also a locality in Murweh Shire
Upper Dawson	Locality	Regional Council of Maranoa	25° 23' 47"	148° 37' 16"	OPN1134	
V Gate	Locality	Regional Council of Maranoa	26° 51' 05"	147° 48' 58"	O PN1134	
Walhallow	Locality	Regional Council of Maranoa	26° 20' 55"	148° 15' 05"	QPN1134	
Wallumbilla	Locality	Regional Council of Maranoa	26° 35' 24"	149° 11' 12"	QPN1134	
Wallumbilla North		Regional Council of Maranoa	26° 26' 01"	149° 14' 57"	QPN1134	
Wallumbilla South	Locality	Regional Council of Maranoa	26° 44' 45"	149° 11' 08"	QPN1134	Boundary change vide
						CHQ022459/476
Warkon	Locality	Regional Council of Maranoa	26° 55' 20"	149° 24' 39"	QPN1134	
Wellesley	Locality	Regional Council of Maranoa	27° 23' 50"	148° 54' 15"	QPN1134	
Weribone	Locality	Regional Council of Maranoa	27° 12' 14"	148° 52' 56"	QPN1134	
Westgrove	Locality	Regional Council of Maranoa	25° 26' 12"	148° 26' 56"	QPN1134	
Womalilla	Locality	Regional Council of Maranoa	26° 33' 59"	147° 47' 53"	QPN1134	
Womblebank	Locality	Regional Council of Maranoa	25° 32' 11"	147° 49' 05"	QPN1134	Boundary change vide
						CHQ022459/477
Wycombe	Locality	Regional Council of Maranoa	27° 30' 37"	148° 36' 54"	QPN1134	-
Yuleba	Locality	Regional Council of Maranoa	26° 36' 35"	149° 23' 12"	QPN1134	
Yuleba North	Locality	Regional Council of Maranoa	26° 28' 32"	149° 28' 00"	QPN1134	
Yuleba South	Locality	Regional Council of Maranoa	26° 43' 37"	149° 23' 34"	QPN1134	
		-				<u> </u>

ENDNOTES

1.

Published in the Gazette on 6 May 2011. Not required to be laid before the Legislative Assembly. 2.

The administering agency is the Department of Environment and Resource Management. Datum of Co-ordinates - Geocentric Datum of Australia 94 File Reference - 040428/5 Maranoa Regional Formerly administered by Roma Regional Council. 3.

4.

5.

6.

© The State of Queensland (SDS Publications) 2011 Copyright protects this publication. Except for purposes permitted by the Copyright Act, reproduction by whatever means is prohibited without the prior written permission of SDS Publications. Inquiries should be addressed to SDS Publications, Gazette Advertising, PO Box 5506, Brendale QLD 4500.





Queensland Government Gazette TRANSPORT AND MAIN ROADS

PP 451207100087

PUBLISHED BY AUTHORITY

ISSN 0155-9370

Vol. 357]

FRIDAY 6 MAY 2011

[No. 5

Transport Infrastructure Act 1994

NOTIFICATION OF DECLARATION AND REVOCATION OF A STATE-CONTROLLED ROAD

Notice is hereby given under sections 24, 25 and 26 of the *Transport Infrastructure Act 1994*, that the road or route, or part of the road or route described in the schedule is hereby declared or revoked as a State-controlled road, as the case may be. As required by the abovementioned sections of the *Transport Infrastructure Act 1994*, the relevant Local Government has been notified and the declaration described in the schedule below is consistent with the department's transport infrastructure strategies.

Craig Wallace Minister for Main Roads, Fisheries and Marine Infrastructure

THE SCHEDULE

That on and from 6 May 2011, the declaration of the State-controlled road specified in Appendix I hereto, be revoked, and in lieu thereof, the road described in Appendix II hereto, be declared a State-controlled road, respectively, under and for the purposes of the *Transport Infrastructure Act* 1994.

The area (that is, alignment and width) of the State-controlled road described in Appendix II shall apply to the full width of the road corridor, where the existing trafficked route is contained within a surveyed road corridor, provided that, where the existing trafficked route is contained within a State reserve, State forest, timber reserve, vacant State land or pastoral holding, the area (that is, alignment and width) shall apply to 30 metres each side of the centre line of the trafficked route.

APPENDIX I

Name of State- controlled Road	Date of Declaration Relevant to Road
No. 14A Flinders Highway (Townsville - Charters Towers) (section of road between the Bruce Highway in Stuart and its intersection with Mount Stuart Road in Roseneath) Townsville City Council	15 January 2010 (Queensland Government Gazette No. 8, 15 January 2010, page 82)

APPENDIX II

No. 14A FLINDERS HIGHWAY (Townsville - Charters Towers) TOWNSVILLE CITY COUNCIL

From its intersection with the Bruce Highway, near the north western corner of the eastern severance of Lot 1 on SP199852 in Stuart, to its intersection with Mount Stuart Road in Roseneath, including the Transport and Main Roads/Queensland Rail Common Area shown on Plan No. SP220269, by the route shown on the approved plan held by the Director-General, Department of Transport and Main Roads, and identified by the registration number RD14A-1-N.

Length ... 3.90 kilometres (approximately)

ENDNOTES

- Published in the Gazette on 6 May 2011. 1.
- 2. Not required to be laid before the Legislative Assembly.
- The administering agency is the Department of Transport and Main Roads. 3.

© The State of Queensland (SDS Publications) 2011 Copyright protects this publication. Except for purposes permitted by the Copyright Act, reproduction by whatever means is prohibited without the prior written permission of SDS Publications. Inquiries should be addressed to SDS Publications, Gazette Advertising, PO Box 5506, Brendale QLD 4500.





PP 451207100087

PUBLISHED BY AUTHORITY

ISSN 0155-9370

Vol. 357]

Friday 6 May 2011

[No. 6

Sustainable Planning Act 2009

PUBLIC NOTICE FRASER COAST REGIONAL COUNCIL ADOPTION OF ADMINISTRATIVE AMENDMENT NO. 3 TO THE MARYBOROUGH CITY PLAN

Notice is given pursuant to section 117 of the *Sustainable Planning Act 2009,* that on 4 May 2011, the Fraser Coast Regional Council adopted an administrative amendment to the Maryborough City Plan.

The planning scheme amendment will have effect on and from 6 May 2011 as part of the Maryborough City Plan as amended December 2010.

The purpose of the administrative amendment is to correct a formatting error in the House Code by removing headings within the Code that pertain to 'Material Change of Use' and 'Building Work'. The applicability section of the Character Protection Code has also been altered to reflect references in the Planning Scheme to an overlay map identifying land as a Heritage Character Area. Table 4.1- Applicability of Codes has also been altered to provide for consistency in this respect.

The general effect of the amendment is to clarify the applicable assessment criteria relevant to activities associated with a Detached House, such as Bed and Breakfast, small units and tennis courts, as well as places identified as being of character significance.

Copies of the planning scheme amendment are available for viewing on Council's website **www.frasercoast.qld.gov.au** or inspection and purchase at the Hervey Bay City Customer Service Centre, 77 Tavistock Street, Torquay and Maryborough City Customer Service Centre, 431-433 Kent Street, Maryborough.

For more information, contact Council on 1300 794 929 or visit Council's Customer Service Centres.

> Lisa Desmond Chief Executive Officer Fraser Coast Regional Council

Sustainable Planning Act 2009

GYMPIE REGIONAL COUNCIL ADOPTION OF PLANNING SCHEME POLICY 08 – INFRASTRUCTURE WORKS FOR COOLOOLA SHIRE PLANNING SCHEME 2005

Notice is given under the *Sustainable Planning Act 2009*, Section 117, that on 27 April 2011, Minute P24/04/11, Council resolved to adopt Planning Scheme Policy 08 – Infrastructure Works, for the former Cooloola Shire Council. The policy took effect on the 28 April 2011.

The purpose and general effect of the policy is to revise the design standards for roadworks, stormwater drainage, water supply and sewerage. The policy also clarifies the role of the Consulting Engineer in the Operational Works process.

A copy of the planning scheme policy and its explanatory statement is available for inspection and/or purchase at the Gympie Regional Council Chambers, Planning and Development Directorate, 242 Mary St, Gympie or **www.gympie.qld.gov.au**

Council's reference number for the policy is 6-6-10-0019.

For further information pertaining to the adopted policy, please contact Council's Project Engineer, Neil Weller on (07)5481 0644.

242 Mary Street, (PO Box 155) Gympie QLD 4570

> Craig Manson Acting Chief Executive Officer

Sustainable Planning Act 2009

GYMPIE REGIONAL COUNCIL ADOPTION OF PLANNING SCHEME POLICY 13 – URBAN ROAD CONTRIBUTIONS FOR COOLOOLA SHIRE PLANNING SCHEME 2005

Notice is given under the *Sustainable Planning Act 2009*, Section 117, that on 27 April 2011, Minute P23/04/11, Council resolved to adopt Planning Scheme Policy 13 – Urban Road Contributions for the former Cooloola Shire Council. The policy took effect on the 28 April 2011.

The purpose and general effect of the amendment is to recalculate and to rationalise the urban road contributions applicable to development.

A copy of the planning scheme policy and its explanatory statement is available for inspection and/or purchase at the Gympie Regional Council Chambers, Planning and Development Directorate, 242 Mary St, Gympie or **www.gympie.qld.gov.au**

Council's reference number for the policy is 6-6-10-0019.

For further information pertaining to the adopted policy, please contact Council's Project Engineer, Neil Weller on (07)5481 0644.

242 Mary Street, (PO Box 155) Gympie QLD 4570

> Craig Manson Acting Chief Executive Officer

> > © The State of Queensland (SDS Publications) 2011

Copyright protects this publication. Except for purposes permitted by the Copyright Act, reproduction by whatever means is prohibited without the prior written permission of SDS Publications. Inquiries should be addressed to SDS Publications, Gazette Advertising, PO Box 5506, Brendale QLD 4500.

[23]



Queensland Government Gazette GENERAL

PP 451207100087

PUBLISHED BY AUTHORITY

ISSN 0155-9370

Vol. 357]

FRIDAY 6 MAY 2011

[No. 7

Department of Justice and Attorney-General Brisbane, 4 May 2011

It is notified that, pursuant to Section 21(5) of the *Justices of the Peace and Commissioners for Declarations Act 1991*, each of the persons whose name appears in the schedule hereunder has been appointed and is registered as a Commissioner for Declarations.

Damien Mealey

Registrar of Justices of the Peace and Commissioners for Declarations

THE SCHEDULE

Richard Dennis BOWEN	LOGANHOLME
David Anthony CASSELS	WARWICK
Neil Gregory ERNST	WORONGARY
Tenille Susan PEARSON	BALD HILLS
Rebecca Anne RICHARDSON	VICTORIA POINT
Madeline Allyce WATTS	YEPPOON
Jessica Marie WHITBY	EVERTON HILLS

Department of Justice and Attorney-General Brisbane, 4 May 2011

It is notified that, pursuant to Section 23 of the *Justices of the Peace* and Commissioners for Declarations Act 1991, each of the persons whose name appears in the schedule hereunder has resigned as a Commissioner for Declarations.

<u>Damien Mealey</u>

	Registrar of Justices of the Peace and Commissioners for Declarations			
THE SCHEDULE	E			
Richard Edward Micklethwait BRIGGS	CHINCHILLA			
Toni-Maree FISCHER	FOREST LAKE			
Damian Cyril PARKER	ROMA			

Bernadine Majella STOOPMAN HAWTHORNE

Department of Justice and Attorney-General Brisbane, 4 May 2011

It is notified that, pursuant to Section 21(5) of the *Justices of the Peace and Commissioners for Declarations Act 1991*, each of the persons whose name appears in the schedule hereunder has been appointed and is registered as a Justice of the Peace (Magistrates Court).

<u>Damien Mealey</u>

<u>Registrar of Justices of the Peace</u> and Commissioners for Declarations

THE SCHEDULE

Peter John BLIGH	MURGON
Harold James Jnr CHAPMAN	CHERBOURG
Bevan Roy COSTELLO	CHERBOURG

Department of Justice and Attorney-General Brisbane, 4 May 2011

It is notified that, pursuant to Section 21(5) of the *Justices of the Peace and Commissioners for Declarations Act 1991*, each of the persons whose name appears in the schedule hereunder has been appointed and is registered as a Justice of the Peace (Qualified).

Damien Mealey

<u>Registrar of Justices of the Peace</u> and Commissioners for Declarations

THE SCHEDULE

SOUTHPORT
RANGEVILLE
BRACKEN RIDGE
WORONGARY
NORMAN GARDENS
UNDERWOOD
TOOWONG
LANGLO
REDCLIFFE
REDCLIFFE
PETRIE
BRACKEN RIDGE
NAMBOUR
MAROOCHYDORE
CORINDA
MOOROOKA
KARANA DOWNS

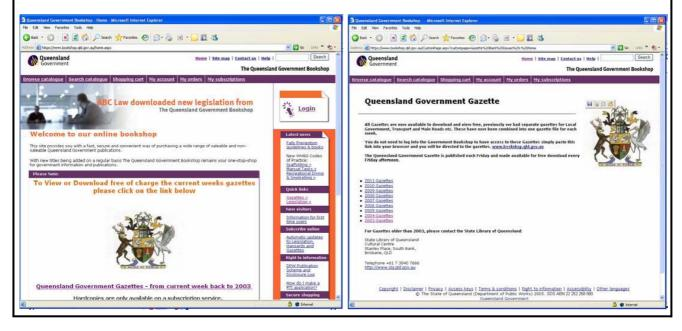
Peter Noel ROBINSON	BRIDGEMAN DOWNS	Department of Justice and Attorney-General Brisbane, 6 May 2010
Clem William RUSSELL Susan Gaye SCHOUTEN	NEWMARKET UPPER COOMERA	His Excellency the Acting Governor, acting by and with the advice of the Executive Council, has approved that-
Tessa Nora STEVENS Bronwynn Jane SUTTON	RIVERHILLS BUDERIM	(a) Stephen KEIM SC be appointed under the <i>Aboriginal Land Act 1991</i> as a part-time Deputy Chairperson of the Land Tribunal
Andrew Paul THWAITE	ALLIGATOR CREEK	on and from 6 May 2011 to and including 5 May 2012; and
Emily Jane Louise TOMS	CENTENARY HEIGHTS	(b) Stephen KEIM SC be appointed by Commission under the Land Court Act 2000 as a member of the Land Court on a
Emma Teresa WHEILDON	LOWER CRESSBROOK	part-time basis on and from 6 May 2011 to and including
Lawrence David WHITING	NORMAN PARK	5 May 2012.
Shane Russell WILSON	RANGEVILLE	PAUL LUCAS MP
Leia WILSON	UPPER COOMERA	
Avgoustina ZERVEAS	BROADBEACH WATERS	

Gazette Back Issues - 2003 to 2011

To view previous years of all Gazettes, please visit our website at:

www.bookshop.qld.gov.au

- 1. Click on the Queensland Government Crest that appears on the front page
- 2. Choose the year required
- 3. Choose the week required
- 4. This should open the PDF copy of the combined gazette for that week (i.e. all Gazettes published for that week).
- 5. Should you have any problems opening the PDF, please contact gazette@sds.qld.gov.au



NOTIFICATION OF THE FILLING OF ADVERTISED VACANCIES

The following appointments to various positions have been made in accordance with the provisions of the *Public Service Act 2008*.

NOTIFICATION OF THE FILLING OF APPOINTMENTS PART I

Any officer who wishes to appeal against any of the promotions set out in Part I must give a written Notice of Appeal - Promotion within 21 days following gazettal of the promotion to -

Appeals Officer, Public Service Commission

Postal Address: PO Box 15190, City East Qld 4002

Street Address: Level 13, 53 Albert Street, Brisbane Qld 4000

Email Address: appeals@psc.qld.gov.au

Web Address: www.psc.qld.gov.au (Refer to Appeals Guide and Directive No. 19/10 Appeals, Schedule C at this address)

Reference Number	Vacancy	Date of Appointment	Name of Appointee	Previous Position and Classification (Unless otherwise indicated)		
QUEENSLA	QUEENSLAND AUDIT OFFICE					
AO 1/11	Queensland Audit Office, Analyst, Performance Management Systems Audit, Public Sector Audit Program, Brisbane (AO4)	08-04-2011	Yatapanage, Sadhana BBusMan	Queensland Audit Office, Analyst, Performance Management Systems Audit - Public Sector Audit Program, Brisbane (AO3)		
AO 2/11	Queensland Audit Office, Analyst, Performance Management Systems Audit, Public Sector Audit Program, Brisbane (AO5)	08-04-2011	Dixon, Michelle BBus	Queensland Audit Office, Analyst, Performance Management Systems Audit - Public Sector Audit Program, Brisbane (AO4)		
AO 2/11	Queensland Audit Office, Analyst, Performance Management Systems Audit, Public Sector Audit Program, Brisbane (AO5)	08-04-2011	Prasad, Ashnil BArts GradDipChrtAcc	Queensland Audit Office, Auditor, Education and Local Government Division - Public Sector Audit Program, Brisbane (AO4)		
AO 3/11	Queensland Audit Office, Senior Analyst, Performance Management Systems Audit, Public Sector Audit Program, Brisbane (AO6)	08-04-2011	Lindsay, Lois BBus(Accty)	Queensland Audit Office, Analyst, Performance Management Systems Audit - Public Sector Audit Program, Brisbane (AO5)		
Departme	NT OF COMMUNITIES					
COM 2984/10B	Cabinet Services Officer, Cabinet Services, Office of the Director General, Brisbane (AO5)	Date of duty	Mellors, Sarah	Administration Officer, Brisbane (AO3)		
DOC 26982/11	Project Manager, Service Delivery Project Office, Service Delivery Improvement and Support, Regional Service Delivery Operations, Brisbane (AO7)	Date of duty	Marie, Roxanne	Program Support Officer, Private Housing Providers Projects Team, Housing Provider Management, Social Housing Programs, Housing and Homelessness Services, Strategy Policy Programs and Performance, Brisbane (AO4)		
DOC 26109/10	Team Leader, Regional Intake Services, Child Safety Youth and Families, Far North Queensland Region, Regional Service Delivery Operations, Cairns (PO5)	Date of duty	Colahan, Elizabeth BScPsych	Child Safety Officer, Cape York South Child Safety Service Centre, Child Safety Youth and Families, Far North Queensland Region, Regional Service Delivery Operations, Cairns (PO3)		

Reference Date of Name of Appointee **Previous Position and Classification** Vacancy Number (Unless otherwise indicated) Appointment DEPARTMENT OF COMMUNITY SAFETY 12-04-2011 Wallis, Samantha DCS Administration Officer Stores, Administrative Officer, Townsville Townsville Correctional Centre, Correctional Centre, Custodial 1412/10B Custodial Operations Directorate, Operations Directorate, Queensland Corrective Services, Queensland Corrective Services, Townsville (AO3) Townsville (AO2) DCS Officer in Charge, Brisbane Region, 18-04-2011 Lloyd, Robert Paramedic, Brisbane Region, Queensland Ambulance Service, Queensland Ambulance Service, 1744/11 Stamford (StnO1) South Brisbane (Para) Officer in Charge, Brisbane Region, DCS 18-04-2011 Poli, Andrew Paramedic, Brisbane Region, Queensland Ambulance Service, Roma Queensland Ambulance Service, 1744/11 Chermside (Para) Street (StnO3) DCS Manager Performance & Contracts, 18-04-2011 Wilson, Gary Principal Adviser Performance, 2078/11B **Operational Support Services**, **Operational Support Services**, Queensland Corrective Services, Queensland Corrective Services, Brisbane (AO8) Brisbane (AO7) DCS State Duty Supervisor, State Disaster 03-05-2011 Holm, Anthony State Duty Officer, State Disaster 2198/11 **Coordination Centre, Operations** Coordination Centre, Operations Branch, Emergency Management Branch, Emergency Management Queensland, Kedron (007) Queensland, Kedron (006) DCS State Duty Supervisor, State Disaster 03-05-2011 O'Neil, Amanda State Duty Officer, State Disaster 2198/11 Coordination Centre, Operations Coordination Centre, Operations Branch, Emergency Management Branch, Emergency Management Queensland, Kedron (007) Queensland, Kedron (006) DCS State Duty Officer, State Disaster 03-05-2011 Curtis, Ayla Administrative Officer, Brisbane 2201/11 **Coordination Centre, Operations** Region, Operations Branch, Branch, Emergency Management **Emergency Management** Queensland, Kedron (006) Queensland, Brisbane (AO2) DCS State Duty Officer, State Disaster 03-05-2011 Russell, Courtney Support Officer, Governance & 2201/11 Coordination Centre, Operations Management Branch, Directorate, Branch, Emergency Management **Emergency Management** Queensland, Kedron (006) Queensland, Kedron (AO3) **EDUCATION AND TRAINING** 21-03-2011 Young, Neil CO Software Assets Manager, Contract Computer Systems Officer, IT 10048/11B Management, Services and Support Solutions and Operations Unit, Unit, Information and Technologies Information and Technologies Branch, Operations Division, Branch, Operations Division, Brisbane (AO6) Brisbane (AO4) COR **Business Services Manager, Tannum** 21-03-2011 Ah Shay, Debbie Administrative Officer, Tannum 20566/10B Sands State School, Education Sands State School, Education Queensland, Central Queensland Queensland, Central Queensland Region (AO3) Region (AO2) Guidance Officer, Clinton State CQR Senior Guidance Officer, Emerald 24-01-2011 Walmsley, Robyn Office Central Queensland Region, 20517/10 School, Central Queensland Emerald (SL2 SG03) Region (SL2 GO1) MFR Business Services Manager, Calamvale 11-04-2011 Bruhn, Melanie Business Services Manager, 10076/11B Community College, Education Calamvale Community College, Queensland, Metropolitan Region, Education Queensland, Brisbane (AO6) Metropolitan Region, Brisbane (AO4)

Reference Number	Vacancy	Date of Appointment	Name of Appointee	Previous Position and Classification (Unless otherwise indicated)
MER 20532/10B	Business Services Manager, Patricks Road State School, Education Queensland, Metropolitan Region, Brisbane (AO3)	21-03-2011	Easley, Patricia	Administrative officer, Patricks Road State School, Education Queensland, Brisbane (AO2)
*	Senior Quality & Regulatory Officer, Office of Higher Education, Tertiary & Non-State Education, Brisbane (AO6)	25-03-2011	O'Regan, Justine	Policy Officer, Office of Higher Education, Tertiary & Non-State Education, Brisbane (AO5)
*	Organisational Health Advisor, Human Resources Branch, Operations Division, Nambour (AO7)	25-03-2011	Arnold, Jan	Senior Rehabilitation Officer, North Coast Region, Nambour (AO6)
*	Principal Technical Manager, IT Solutions & Operations, IT Branch, Operations, Brisbane (AO8)	25-03-2011	Hotchkiss, Kevin	Technical Officer, Platform Operations, IT Solutions & Operations, IT Branch, Operations, Brisbane (A07)
*	Principal Technical Manager, IT Solutions & Operations, IT Branch, Operations, Brisbane (AO8)	25-03-2011	Long, Nicholas	Manager – Support & Operations, Services & Support, IT Solutions & Operations, IT Branch, Operations, Brisbane (A07)
*	Regional Support Officer, Darling Downs South West Region (AO4)	13-04-2011	Althaus, Julie	Executive Services Officer, Darling Downs South West Region (AO3)
SUN 10502/09B	Business Services Manager, Noosa District State High School, Education Queensland, North Coast Region, Sunshine Coast (AO3)	12-04-2010	Etherington, Katrina	Administrative Officer, Pomona State School, Education Queensland, Brisbane, North Coast Region (AO2)

APPOINTMENT PART I - APPEALABLE

* In accordance with section 7.15 of Recruitment & Selection Directive 1/10.

Employment, Economic Development and Innovation

	Manager (Operations), Biosecurity Queensland, Control Centre, Biosecurity Queensland, Queensland Primary Industries & Fisheries, Brisbane (AO8)	04-04-2011		Manager (Operations), Biosecurity Queensland,Control Centre, Biosecurity Queensland, Queensland Primary Industries & Fisheries, Brisbane (AO7)
--	---	------------	--	--

* This appointment was made in accordance with Recruitment & Selection Directive 01/10 *S7.15 Direct Appointment to roles at a higher level.*

Environment and Resource Management

ERM 11962/11B	Senior Media Officer, Media Services, Client Communications and Information, Corporate Services, Brisbane (AO6)	Date of duty	Dobbyn, Andrea Mary	Senior Media Officer, Media Services, Client Communications and Information, Corporate Services, Brisbane (AO5)
ERM 10703/10	Senior Environmental Officer, Environmental Services, Central West Region, Regional Service Delivery, Operations and Environmental Regulator, Mackay (PO3)	Date of duty	Oliver, Jacinta BSc	Environmental Officer, Environmental Services, Central West Region, Regional Service Delivery, Operations and Environmental Regulator, Mackay (PO2)
ERM 10642/10	Senior Policy Officer, Policy Coordination, Policy Coordination and Program Management, Office of Climate Change, Brisbane (AO6)		Manchon, Christophe Robert	Executive Assistant, Policy Development and Implementation, Office of Climate Change, Brisbane (AO3)

Reference Number	Vacancy	Date of Appointment	Name of Appointee	Previous Position and Classification (Unless otherwise indicated)
ERM 12083/11	Senior Environmental Officer, Redlands, Environmental Services South, South East Region, Regional Service Delivery, Operations and Environmental Regulator, Woolloongabba (AO5)	Date of duty	Knudsen, Earl	Senior Inspector, Redlands, Environmental Services South, South East Region, Regional Service Delivery, Operations and Environmental Regulator, Woolloongabba (TO3)
ERM 11629/11	Team Leader, Western Region, Terrestrial, Queensland Parks and Wildlife Service, Operations and Environmental Regulator, Cairns (AO6)	Date of duty	Grant, Claire Elizabeth	Senior Ranger, Western Region, Terrestrial, Queensland Parks and Wildlife Service, Operations and Environmental Regulator, Charleville (AO5)
ERM 12089/11	Business Manager, Directorate, Natural Resources and Environment, Brisbane (AO8)	Date of duty	Skinner, Bradley William Gordon	Business Manager, Directorate, Natural Resources and Environment, Brisbane (AO7)
ERM 26909/11	Senior HR Advisor WHS, Safety and Health, Human Resources, Corporate Services, Brisbane (AO5)	21-04-2011	Barnes, Nicola	Project Officer, Workforce Capability and Performance, Department of Education and Training, Brisbane (AO4)
JUSTICE AI	nd Attorney-General			
J 2253/11	Regional Operations Manager, WHS Robina, WHS Brisbane South/Gold Coast, Operations Directorate, Workplace Health and Safety Queensland, Office of Fair and Safe Work Queensland, Robina (AO7)	21-04-2011	Billiet, Raymond James	Principal Inspector (Operations), WHS Robina, WHS Brisbane South/ Gold Coast, Operations Directorate, Workplace Health and Safety Queensland, Office of Fair and Safe Work Queensland, Robina (AO6)
Queensla	AND POLICE SERVICE		1	
PO 1771/11	Queensland Government Agency Officer, Isisford Division, Longreach District, Central Region, Isisford (AO3)	Date of duty	Trickett, Kim Louise	Administrative Officer, Hervey Bay Division, Maryborough District, North Coast Region, Hervey Bay (AO2)
QUEENSLA	and Studies Authority			
QSA 06/11	Assessment Operations Officer, Assessment Operations Unit, Assessment and Reporting Division, Brisbane (AO4)	06-04-2011	Cloete, Lisa	Executive Support Officer, Service Management, CorpTech, Brisbane (AO3)
QSA 06/11	Assessment Operations Officer, Assessment Operations Unit, Assessment and Reporting Division, Brisbane (AO4)	06-04-2011	Okay-Alika, Nikole	Administrative Officer, Assessment Operations Unit, Assessment and Reporting Division, Brisbane (AO2)
QSA 07/11	Assistant Assessment Operations Officer, Assessment Operations Unit, Assessment and Reporting Division, Brisbane (AO3)	06-04-2011	McLean, Natalie	Administrative Officer, Assessment Operations Unit, Assessment and Reporting Division, Brisbane (AO2)
QSA 10/11	Manager, K-10 Resources Unit, P-12 Resources Branch, Curriculum Services Division, Brisbane (AO8)	27-04-2011	Whiting, Robyn	Principal Project Officer, QCATs Unit, Assessment Resources Branch, Assessment and Reporting Division, Brisbane (AO7)
TRANSPOR	rt and Main Roads			
TMR 6462/11	Principal Engineer (Traffic), Road Operations, Asset and Operations, Brisbane (PO5)	Date of duty	Wood, Marle BEngPhD	Senior Data Analyst (Traffic Performance), Asset and Operations, Operations, Brisbane (AO6)

Reference Number	Vacancy	Date of Appointment	Name of Appointee	Previous Position and Classification (Unless otherwise indicated)
TMR 6542/11B	Project Support Officer, Road Safety Branch, Road Safety and System Management Division, Brisbane (AO3)	Date of duty	Barker, Jennifer	Administration Officer, Brisbane City Division, Queensland Police Services, Brisbane(AO2)
TMR 6638/11B	Senior Consultant (Human Resources), Development and Services, RoadTek, Brisbane (AO6)	Date of duty	Hoare, Katherine	Advisor (Human Resources), Development and Services, RoadTek, Brisbane (AO5)
TMR 6638/11B	Senior Consultant (Capability Development), Development and Services, RoadTek, Brisbane (AO6)	Date of duty	Gard, Andrew	Program Support Coordinator (HR), Development and Services, RoadTek, Brisbane (AO4)
TMR 6671/11	Senior Environmental Officer, Metropolitan Region, Assets and Operations, Brisbane (PO4)	Date of duty	Bathe, Sara BEnvSc	Environmental Officer, Metropolitan Region, Assets and Operations, Brisbane (PO3)
TMR 6886/11	Principal Designer (Civil), Core Technology Services, Asset and Operations, Brisbane (PO5)	Date of duty	Campbell, Colin BEngtech(Civil)	Senior Designer, Asset and Operations, Operation Division, Brisbane (PO4)
TMR 7056/11	Designer (Civil), Wide Bay/Burnett Region, Assets and Operations, Bundaberg (PO3)	Date of duty	Riemer, Darryl BEngtech(Civil)	Designer, Wide Bay/Burnett Region, Asset and Operations, Bundaberg (PO2)
TMR 6779/11B	Manager (Corporate Support), Marine Operations Branch, Maritime Safety Queensland, Townsville (AO6)	Date of duty	Bastin-Byrne, Desley	Regional Coordinator (Northern), Transport Services Division, Operations Group, Townsville (AO5)
TMR 6887/11	Principal Property Officer, Property Negotiation, Property Services, Brisbane (PO5)	Date of duty	Rowley, Christopher Registered Valuer	Senior Property Officer, Program Development & Management Unit, Investment & Program Development, Brisbane (PO4)
Queensla	AND WATER COMMISSION	, ,	1	•
QWC 6626/11	Finance/Economic Modeller, Water Reform, Brisbane (PO6)	31-03-2011	Bidstrup, Thomas	Senior Strategic Information Analyst, Regional Water Information Management, Office of the Chief Executive Officer, Brisbane (AO7)

APPOINTMENT PART I - APPEALABLE

NOTIFICATION OF THE FILLING OF APPOINTMENTS PART II

Appointments have been approved to the undermentioned vacancies. Appeals do not lie against these appointments.

Reference Number	Vacancy	Date of Appointment	Name of Appointee		
Education and Training					
~ CO 10054/11	ePublishing Officer, Web and Digital Delivery Unit, Information and Technologies Branch, Operations Division, Coorparoo (AO3)	09-05-2011	Butler, Alison		
^ CO 20569/10	Senior Claims Officer, Organisational Health Unit, Human Resources Branch, Operations Division, Brisbane (AO4)	17-01-2011	Caloiero, John		

Reference Date of Appointment Name of Appointee Vacancy Number & CO Project Officer (Specified), Queensland Indigenous 18-04-2011 Upkett, Hayley Education Consultative Committee (QIECC), Indigenous 10084/11 Education and Training Futures, Inala (AO4) Senior Communication Officer (Specified), Queensland & CO 11-04-2011 Thompson, Karla Indigenous Education Consultative Committee, 10052/11 Indigenous Education and Training Futures, Brisbane (AO5) Delaney, Princess BSpeechPathology && CO Speech-Language Pathologist, Various locations (PO2) 17-01-2011 20411/10 !CO Speech-Language Pathologist, Various locations (PO2) 18-01-2011 Seidel, Julia 20411/10 **MSpeechPathology** !! CO Speech-Language Pathologist, Various locations (PO2) 21-01-2011 So, Naomi 20411/10 **MSpeechPathology** ~~ CO Kippax, Rebecca Speech-Language Pathologist, Various locations (PO2) 18-01-2011 20411/10 **MSpeechPathology** ## CO Speech-Language Pathologist, Various locations (PO2) 18-01-2011 Thompson, Laura 20411/10 **MSpeechPathology** CO Speech-Language Pathologist, Various locations (PO2) 20-01-2011 O'Brien, Jenna BSpeechPathology 20411/10 CO Speech-Language Pathologist, Various locations (PO2) 31-01-2011 Ripper, Meg 20411/10 BSpeechPathology CO Assistant Finance Officer, Accounts Payable Unit, Finance 04-04-2011 Jiang, Jiayuan 20268/10B Branch, Operations Division, Brisbane (AO3) Senior Project Officer (Specified), Museum of Tropical ** CO 27-04-2011 Murgha, Letitia Queensland, Teaching and Learning Branch, Education 10063/11 Queensland Division, Townsville (AO6) Customer Services Officer, Training Queensland #@ CO 15-04-2011 Rae, Ainsley 10027/11 Customer Centre, Training Queensland and Regional Services, TAFE Queensland and DET Regional Operations, Brisbane (AO3) #@ CO Customer Services Officer, Training Queensland 15-04-2011 Paterson, Natalie Customer Centre, Training Queensland and Regional 10027/11 Services, TAFE Queensland and DET Regional Operations, Brisbane (AO3) Manager, Financial Sustainability and Investment, CO 11-04-2011 Tanner, Mark 10044/10B Financial Strategy and Policy Unit, Finance Branch, Operations Division, Brisbane (AO8) Executive Services Officer (Specified), Queensland & CO 13-04-2011 Bond, Janine 10083/11 Indigenous Education Consultative Committee, Indigenous Education and Training Futures, Brisbane (AO3) CO Principal Business Analyst, Financial Sustainability and 05-04-2011 Killerby, Paul 10045/11B Investment Team, Financial Strategy and Policy Unit, Finance Branch, Operations Division, Brisbane (AO7) » CO Executive Support Officer, Disability Review, Student 03-05-2011 Oulds, Marilyn Services Branch, Education Oueensland Division. 10074/11 Brisbane (AO3) # CQR Project Officer - Senior Phase, Mackay Education Office, 20-01-2011 Windsor, Brenda 20537/10 Central Queensland Region, Mackay (AO4)

Reference Number	Vacancy	Date of Appointment	Name of Appointee
^ CQR 20560/10	Computer Assistant, Central Queensland Region, Rockhampton, Gladstone and Mackay (OO3)	25-01-2011	Mattingley, Bruce
^ CQR 20560/10	Computer Assistant, Central Queensland Region, Rockhampton, Gladstone and Mackay (OO3)	24-01-2011	Wilde, Anthony
^ CQR 20560/10	Computer Assistant, Central Queensland Region, Rockhampton, Gladstone and Mackay (OO3)	24-01-2011	Burrows, Jeffery
@@ CQR 20560/10	Computer Assistant, Central Queensland Region, Rockhampton, Gladstone and Mackay (OO3)	20-01-2011	Head, Oscar
^ CQR 20560/10	Computer Assistant, Central Queensland Region, Rockhampton, Gladstone and Mackay (OO3)	25-01-2011	Weedon, Daniel
^ CQR 20560/10	Computer Assistant, Central Queensland Region, Rockhampton, Gladstone and Mackay (OO3)	24-01-2011	Ross, Brian
< DSR 10026/11	Job Placement Officer, Murgon State High School, Education Queensland, Darling Downs South West Region (AO3)	14-03-2011	Suchoronczak, Sharon
* MER 10057/11	Business Services Manager, Sunnybank Hills State School, Education Queensland, Metropolitan Region, Brisbane (AO4)	01-04-2011	Swee, Carol
^ NCR 20556/10	Business Services Manager, Dakabin State School, Education Queensland, North Coast Region, Sunshine Coast (AO3)	17-01-2011	Butter, Cathryn
SER 10042/11B	Senior Facilities Officer, South East Regional Office, South East Region, Various locations, South Coast (AO6)	04-04-2011	Wanrooy, Megan
# SER 10031/11	Senior Multimedia Developer, Tallebudgera Outdoor Education Centre, Tallebudgera Beach School, Education Queensland Division, South East Region, Gold Coast (TO4)	11-04-2011	Archer, Ryan BComnDes
~@ SER 20515/10	Business Services Manager, Wynnum State School, Education Queensland, South East Region, Gold Coast (AO3)	17-01-2011	Kruger, Joanne
@ SUN 20279/10	Computer Technician, Caboolture East State School, Education Queensland, North Coast Region, Sunshine Coast (TO2)	12-07-2010	Liddicoat, Laurence CertIT
^^ SUN 20164/10	Senior Computer Assistant, Maleny State School, Education Queensland, North Coast Region (OO5)	12-07-2010	Charlton, Brett CertIT
** SUN 20205/10	Senior Computer Assistant, Pialba State School, Education Queensland, Wide Bay Burnett (004)	15-03-2011	Freeman, Andrew
# SUN 20261/10	Vocational Project Officer, Aldridge State High School, North Coast Region, Education Queensland (AO3)	05-03-2010	Terry, Julie

Reference Number	Vacancy	Date of Appointment	Name of Appointee				
 Temporary 	position until 30-09-2011 unless otherwise determined. position until 30-06-2011 unless otherwise determined. position until 31-12-2012 unless otherwise determined. y position until 16-12-2011 unless otherwise determined. position until 08-07-2011 unless otherwise determined. position until 01-07-2011 unless otherwise determined. y position until 10-07-2011 unless otherwise determined. y position until 26-04-2011 unless otherwise determined. position until 18-01-2012 unless otherwise determined. y position until 30-06-2012 unless otherwise determined. position until 31-12-2011 unless otherwise determined. position until 30-06-2012 unless otherwise determined. position until 30-06-2012 unless otherwise determined. position until 30-06-2012 unless otherwise determined. position until 30-01-2012 unless otherwise determined. position until 30-01-2012 unless otherwise determined. position until 30-02-2012 unless otherwise determined. position until 30-03-2012 unless otherwise determined. position until 11-07-2011 unless otherwise determined. position until 11-07-2011 unless otherwise determined.	I.					
Queensla	ND POLICE SERVICE						
PO 1801/11b	Manager Service Operations, Public Safety Network Management Centre, Corporate Services, Brisbane (SO)	14-04-2011	Tomic, Angela Roza Stana Sima				
TRANSPOR	Transport and Main Roads						
TMR 5556/10C	Assistant Director (Budget and Financial Planning), Budget and Financial Planning, Finance, Brisbane (SO)	Date of duty	Fellows, Christopher				
TMR 7094/11	Executive Director (Capability Services), Chief Operations, Operations Group, Brisbane (S122)	Date of duty	Hart, Stephen				

Government and Public Notices In the Gazetti	FS	AS F	RN	M		
			ŇŬ			
1 JULY 2010 INCLUDES 3% CPI INCREASE						
	N	ew Price		GST		Total
Extraordinary Gazette - Full Page Text						
Formatted electronic files or E-mail (check for compatibility) per page	\$	211.95	\$	21.20	\$	233.1
PROFESSIONAL REGISTER AND LISTS GAZETTES						
Formatted electronic files or E-mail (check for compatibility) 0-50 pages	•	126.10	•		•	
Formatted electronic files or E-mail (check for compatibility) 51+ pages	Ş	107.40	Ş	10.74	Ş	118.14
ENVIRONMENT AND RESOURCE MANAGEMENT GAZETTE AND TRANSPORT AND MAIN ROADS GAZETTE						
Formatted electronic files or E-mail (check for compatibility) per page	\$	133.80	\$	13.38	\$	147.1
LOCAL GOVERNMENT GAZETTE	ć	244.05	ć	24.20	ć	222.4
Formatted electronic files or E-mail (must be compatible) Full page text Formatted electronic files or E-mail (that require formatting to make compatible) Full page text	•	211.95 245.72	•	21.20 24.57	-	
Single column, all copy to set	\$	2.25	-	0.23		2,0.2
Double column, all to set	\$	4.56	-		•	5.0
Single column, formatted electronic files or E-mail (check for compatibility)	\$	0.82	-			0.9
Double column, formatted electronic files or E-mail (check for compatibility)	\$	1.66	\$	0.17	\$	1.8
N						
Vacancies Gazette is no longer published - Appointment Notices now appear within the Ge	INE	RAL GAZE	TTE			
General Gazette - Full Page Text						
Formatted electronic files or E-mail (must be compatible)	\$	211.95	\$	21.20	\$	233.1
Formatted electronic files or E-mail (that require formatting to make compatible)	\$	245.72	\$	24.57	\$	270.2
General Gazette - Per MM text						
Single column, all copy to set	\$	2.25	-	0.23		2.4
Double column, all to set	\$	4.56	-			5.02
Single column, formatted electronic files or E-mail (check for compatibility) Double column, formatted electronic files or E-mail (check for compatibility)	\$ \$	0.82 1.66	-	0.08 0.17		0.90 1.83
boaste cotanini, ionnattea electionic mes of E-mail (check for compatibility)	Ļ	1.00	Ş	0.17	Ļ	1.0.
General Gazette - Appointment Notices Part I (Appealable) and Part II (Non-Appealable)						
Appointments - Part I & Part II						
2 lines	\$	41.20		4.12		
3 lines	\$	57.68		5.77		63.4
4 lines	\$			7.42		
5 lines	\$		•	8.65	•	
6 lines		103.00 115.36		10.30 11.54		
	-	115.56				
7 lines 8 lines			Ş			
8 lines			S	14.01		104.0
		140.08	\$	14.01	, ,	
8 lines			\$	14.01	Ĵ	
8 lines 9 lines General Gazette - Liquor Notice All copy to set	\$				•	359.4
8 lines 9 lines GENERAL GAZETTE - LIQUOR NOTICE All copy to set Formatted electronic files or E-mail (check for compatibility)	\$	140.08	\$	32.68	\$ \$	7.9
8 lines 9 lines GENERAL GAZETTE - LIQUOR NOTICE All copy to set Formatted electronic files or E-mail (check for compatibility) One Copy of the gazette posted is included in this price	\$	140.08	\$		\$ \$	7.9
8 lines 9 lines GENERAL GAZETTE - LIQUOR NOTICE All copy to set Formatted electronic files or E-mail (check for compatibility) One Copy of the gazette posted is included in this price	\$	140.08	\$	32.68	\$ \$	7.9
8 lines 9 lines GENERAL GAZETTE - LIQUOR NOTICE All copy to set Formatted electronic files or E-mail (check for compatibility)	\$	140.08	\$	32.68	\$ \$	7.9
8 lines 9 lines GENERAL GAZETTE - LIQUOR NOTICE All copy to set Formatted electronic files or E-mail (check for compatibility) One Copy of the gazette posted is included in this price Additional copies of these Gazettes are available on request @ \$7.98 each (includes GST & Postage) GENERAL GAZETTE - GAMING MACHINE NOTICE	\$	140.08	\$ TO	32.68	\$ \$ \$	7.98 367.4
8 lines 9 lines GENERAL GAZETTE - LIQUOR NOTICE All copy to set Formatted electronic files or E-mail (check for compatibility) One Copy of the gazette posted is included in this price Additional copies of these Gazettes are available on request @ \$7.98 each (includes GST & Postage)	\$	140.08 326.81	\$ TO	32.68 TAL:	\$ \$ \$	7.98 367.4 390.7
8 lines 9 lines GENERAL GAZETTE - LIQUOR NOTICE All copy to set Formatted electronic files or E-mail (check for compatibility) One Copy of the gazette posted is included in this price Additional copies of these Gazettes are available on request @ \$7.98 each (includes GST & Postage) GENERAL GAZETTE - GAMING MACHINE NOTICE All copy to set	\$	140.08 326.81	\$ <u>T0</u> \$	32.68 TAL:	\$ \$ \$ \$ \$	7.98 367.4 390.7 7.98
8 lines 9 lines GENERAL GAZETTE - LIQUOR NOTICE All copy to set Formatted electronic files or E-mail (check for compatibility) One Copy of the gazette posted is included in this price Additional copies of these Gazettes are available on request @ \$7.98 each (includes GST & Postage) GENERAL GAZETTE - GAMING MACHINE NOTICE All copy to set Formatted electronic files or E-mail (check for compatibility)	\$	140.08 326.81	\$ <u>T0</u> \$	32.68 TAL: 35.52	\$ \$ \$ \$ \$	7.93 367.4 390.7 7.93
8 lines 9 lines GENERAL GAZETTE - LIQUOR NOTICE All copy to set Formatted electronic files or E-mail (check for compatibility) One Copy of the gazette posted is included in this price Additional copies of these Gazettes are available on request @ \$7.98 each (includes GST & Postage) GENERAL GAZETTE - GAMING MACHINE NOTICE All copy to set Formatted electronic files or E-mail (check for compatibility) One Copy of the gazette posted is included in this price Additional copies of these Gazettes are available on request @ \$7.98 each (includes GST & Postage)	\$	140.08 326.81	\$ <u>T0</u> \$	32.68 TAL: 35.52	\$ \$ \$ \$ \$	7.93 367.4 390.7 7.93
8 lines 9 lines GENERAL GAZETTE - LIQUOR NOTICE All copy to set Formatted electronic files or E-mail (check for compatibility) One Copy of the gazette posted is included in this price Additional copies of these Gazettes are available on request @ \$7.98 each (includes GST & Postage) GENERAL GAZETTE - GAMING MACHINE NOTICE All copy to set Formatted electronic files or E-mail (check for compatibility) One Copy of the gazette posted is included in this price Additional copies of these Gazettes are available on request @ \$7.98 each (includes GST & Postage) GENERAL GAZETTE - PROBATE NOTICE	\$ \$ \$	140.08 326.81 355.23	\$ <u>T0</u> \$ <u>T0</u>	32.68 TAL: 35.52 TAL:	\$ \$ \$ \$ \$	7.99 367.4 390.7 7.99 398.7
8 lines 9 lines GENERAL GAZETTE - LIQUOR NOTICE All copy to set Formatted electronic files or E-mail (check for compatibility) One Copy of the gazette posted is included in this price Additional copies of these Gazettes are available on request @ \$7.98 each (includes GST & Postage) GENERAL GAZETTE - GAMING MACHINE NOTICE All copy to set Formatted electronic files or E-mail (check for compatibility) One Copy of the gazette posted is included in this price Additional copies of these Gazettes are available on request @ \$7.98 each (includes GST & Postage) GENERAL GAZETTE - PROBATE NOTICE All copy to set	\$ \$ \$	140.08 326.81	\$ <u>T0</u> \$ <u>T0</u>	32.68 TAL: 35.52 TAL:	\$ \$ \$ \$ \$ \$ \$ \$ \$ \$ \$ \$ \$ \$ \$ \$ \$ \$ \$	7.93 367.4 390.7 398.7 398.7
8 lines 9 lines GENERAL GAZETTE - LIQUOR NOTICE All copy to set Formatted electronic files or E-mail (check for compatibility) One Copy of the gazette posted is included in this price Additional copies of these Gazettes are available on request @ \$7.98 each (includes GST & Postage) GENERAL GAZETTE - GAMING MACHINE NOTICE All copy to set Formatted electronic files or E-mail (check for compatibility) One Copy of the gazette posted is included in this price Additional copies of these Gazettes are available on request @ \$7.98 each (includes GST & Postage) GENERAL GAZETTE - PROBATE NOTICE All copy to set Formatted electronic files or E-mail (check for compatibility)	\$ \$ \$	140.08 326.81 355.23	\$ <u>T0</u> \$ <u>T0</u> \$	32.68 TAL: 35.52 TAL: 12.48	\$ \$ \$ \$ \$ \$ \$ \$ \$ \$ \$ \$ \$ \$ \$ \$ \$ \$ \$	7.94 367.4 390.7 7.94 398.7 137.2 7.94
8 lines 9 lines GENERAL GAZETTE - LIQUOR NOTICE All copy to set Formatted electronic files or E-mail (check for compatibility) One Copy of the gazette posted is included in this price Additional copies of these Gazettes are available on request @ \$7.98 each (includes GST & Postage) GENERAL GAZETTE - GAMING MACHINE NOTICE All copy to set Formatted electronic files or E-mail (check for compatibility) One Copy of the gazette posted is included in this price Additional copies of these Gazettes are available on request @ \$7.98 each (includes GST & Postage)	\$ \$ \$	140.08 326.81 355.23	\$ <u>T0</u> \$ <u>T0</u> \$	32.68 TAL: 35.52 TAL:	\$ \$ \$ \$ \$ \$ \$ \$ \$ \$ \$ \$ \$ \$ \$ \$ \$ \$ \$	7.94 367.47 390.75 7.94 398.73

Collections Act 1966

NOTIFICATION OF REMOVAL OF CHARITIES FROM THE REGISTER OF CHARITIES

I, Theo Haralampou, Delegate of the Director-General, Department of Justice and Attorney General, hereby give notice that the Associations named in the following Schedule have been removed from the Register of Charities.

SCHEDULE

Adam Scott Foundation

Alola Foundation Limited

Australian And New Zealand Intensive Care Foundation

Australian Charity Round Up

Australian Crohns And Colitis Association (Queensland) Inc. Australian Red Cross Society Queensland Division

- Biggenden Branch

Australian Red Cross Society Queensland Division

- Capricorn Coast Branch

Australian Red Cross Society Queensland Division - Enoggera Branch

Australian Red Cross Society Queensland Division

- Goomboorian Branch

Australian Red Cross Society Queensland Division - Hervey Bay Branch

Australian Red Cross Society Queensland Division - Kilcoy Branch Australian Red Cross Society Queensland Division - Laidley Branch

Australian Red Cross Society Queensland Division

- Pine Rivers Branch Australian Red Cross Society Queensland Division

- Salisbury/Coopers Plains Branch

Australian Red Cross Society Queensland Division - Toowoomba Branch

- IUUWUUIIIDd DidiiCii Dahinda District IIaan

Babinda District Hospital & Community Welfare Association Inc. Basil Stafford Training Centre Parents & Friends Association Inc. Breathe Easy Ipswich Inc.

C.O.S.O Connections (Australia)

Chaianne Ramage Foundation Inc

Corporate Angel Network Of Australia

Depressionet

Earth Share Australia Limited Emotional Fitness Foundation

Family Focus Australia Limited

Glasshouse Country Meals On Wheels

Iglesia Evangelica Pentecostal Inc.

International Diabetes Institute

Kiberasupport

Kidscanltd Limited

Mercy Ministries Incorporated

Queensland Spinal Injury Assistance Foundation

Rays Of Hope Benevolent Trust

Royal Blind Foundation Of Queensland

Special Olympics Queensland Incorporated

Tackers Foundation Limited

The Ecumenical Refugee Support Group Inc

The Leukaemia Foundation Of Queensland Bundaberg And District Branch Inc.

The Leukaemia Foundation Of Queensland Fraser Coast Branch Inc. Townsville Area Street Kids Association Inc. Upside Down Association Incorporated

> T Haralampou Delegate of the Director-General

Court Funds Regulations 1999 Court Funds Act 1973

NOTICE TO ACCOMPANY LIST

(Regulation 30 (1))

Notice is hereby given pursuant to Regulation 30(1) of the *Court Funds Regulations 1999* that

 a) a person entitled to the amount mentioned in the list may apply to the Caboolture Magistrates Court on or before the 31st May 2011, to be given the security or paid the amount;

- b) if an application is not made under paragraph (a), an order may be made that
 - i. in the case of an amount of money the amount be paid into the Consolidated Fund; or
 - ii. in the case of a security the security be sold and the proceeds paid into the Consolidated Fund.

Dated this 5th day of April 2011

MARK CALDWELL

PRINCIPAL REGISTRAR MAGISTRATES COURT 30 KING STREET CABOOLTURE PH. (07) 5431 2200

List of inactive accounts

Court Funds Act 1973 Court Funds Regulation 1999 Regulation 30 (1)

Prepared by the Registrar of the Caboolture Magistrates Court in respect of accounts that were credited with money or securities in court that had not been dealt with other than by continuous investment, or continuous payment of interest, in the previous six years immediately preceding 1 January 2011.

Title of Action	Date lodged	Amount held (plus interest to end of March 2011)
M351/08 Ronald David Fletcher & John Fletcher and Richard Winstanley & Margaret Winstanley	09/12/1997	\$863.73
M600/98 J A & J R Gilmore and J T & E A McGill	12/02/1998	\$1828.01
M264/96 & M650/95 Trevor John Schmeirer as Trustee for Gary Colin Michael t/a Michael's Plumbing and G W Chalmers and State of Queensland	31/05/2001	\$9813.99

ENROLMENT MANAGEMENT PLANS

In accordance with Chapter 8, Part 3 Section 170, of the *Education (General Provisions) Act 2006*, Enrolment Management Plans for the following schools have been approved by the Executive Director, Strategy and Planning Branch, Brisbane.

Copies of Enrolment Management Plans are available for public inspection, without charge during normal business hours at the department's head office, and accessible on the department's website, http://education.qld.gov.au/schools/catchment

Region:MetropolitanSchool:Bulimba State School

Government Owned Corporations Act 1993

Section 114

NOTICE

We hereby give notice that the public sector policy entitled *Queensland Code of Practice for the Building and Construction Industry*, as amended from time to time, is to apply to Queensland Rail Limited and, as far as practicable, to all of its subsidiaries.

RACHEL NOLAN MP Minister for Finance and The Arts ANNASTACIA PALASZCZUK MP Minister for Transport and Multicultural Affairs Government Owned Corporations Act 1993

Section 114

NOTICE

We hereby give notice that the public sector policy entitled *Local Industry Policy*, as amended from time to time, is to apply to Queensland Rail Limited and, as far as practicable, to all of its subsidiaries.

RACHEL NOLAN MP ANNASTACIA PALASZCZUK MP Minister for Finance and The Arts Multicultural Affairs

Government Owned Corporations Act 1993

Section 114

NOTICE

We hereby give notice that the public sector policy entitled *QFleet ClimateSmart Policy*, as amended from time to time, is to apply to Queensland Rail Limited and, as far as practicable, to all of its subsidiaries.

RACHEL NOLAN MP Minister for Finance and The Arts ANNASTACIA PALASZCZUK MP Minister for Transport and Multicultural Affairs

Government Owned Corporations Act 1993

Section 114

NOTICE

We hereby give notice that the public sector policy entitled *State Procurement Policy*, as amended from time to time, is to apply to Queensland Rail Limited and, as far as practicable, to all of its subsidiaries.

RACHEL NOLAN MP	ANNASTACIA PALASZCZUK MP
Minister for Finance and	Minister for Transport and
The Arts	Multicultural Affairs

Government Owned Corporations Act 1993

Section 114

NOTICE

We hereby give notice that the public sector policy entitled *Queensland Government Sport and Recreation Sponsorship Policy*, as amended from time to time, is to apply to Queensland Rail Limited and, as far as practicable, to all of its subsidiaries.

RACHEL NOLAN MP Minister for Finance and The Arts ANNASTACIA PALASZCZUK MP Minister for Transport and Multicultural Affairs

Motor Racing Events Act 1990

NOTICE

I, Philip Gerard Reeves, Minister for Child Safety and Minister for Sport give notice that the period fixed for the purpose of section 14(1)(b) of the *Motor Racing Events Act 1990* (removal of unattended vehicles within the declared area) for the Sucrogen Townsville 400 is the period between 16 May 2011 to midday 7 July 2011 and midday 11 July 2011 to 5 August 2011.

PHIL REEVES MP

Minister for Child Safety and Minister for Sport

State Development and Public Works Organisation Act 1971

DECLARATION OF A SIGNIFICANT PROJECT

I, Keith Roger Davies, appointed as the Coordinator-General, do hereby declare the Lower Fitzroy River Infrastructure Project, as defined in the Initial Advice Statement dated November, 2010 to be a significant project, for which an Environmental Impact Statement is required, pursuant to section 26(1)(a) of the *State Development and Public Works Organisation Act 1971*.

I nominate the Gladstone Area Water Board and SunWater Limited to be the proponents for this project.

This declaration takes effect from the date of its publication in the gazette, pursuant to section 26(4) of the *State Development* and Public Works Organisation Act 1971.

NOTIFICATION OF DANGER TO MARINE SAFETY

Transport Operations (Marine Safety) Regulation 2004

Maritime Safety Queensland Brisbane, 18 April 2011

I, Patrick Quirk, General Manager, Maritime Safety Queensland, pursuant to Section 221 (2) of the *Transport Operations (Marine Safety) Regulation 2004*, declare that a person must not anchor, berth, moor or operate a ship (other than a ship operated by those persons listed in Schedule C) within the waters described in Schedules A and B until further notice.

SCHEDULE A

The waters as shown on map (S9-170) prepared by Maritime Safety Queensland and held at the Maritime Safety Queensland offices in Mackay and Airlie Beach.

- from a point on the High Water Mark of the shoreline at approximate position latitude 20°16.160'S, longitude 148°43.638'E
- then in a southerly direction (in Muddy Bay) to approximate position latitude 20°16.188'S, longitude 148°43.638'E
- then in an easterly direction (in Muddy Bay) to approximate position latitude 20°16.193'S, longitude 148°43.389'E

SCHEDULE B

The waters as shown on map (S9-170) prepared by Maritime Safety Queensland and held at the Maritime Safety Queensland offices in Mackay and Airlie Beach.

- from a point on the High Water Mark of the shoreline at approximate position latitude 20°16.324'S, longitude 148°43.602'E
- then in a south-easterly direction (in Muddy Bay) to approximate position latitude 20°16.376'S, longitude 148°43.599'E
- then in an easterly direction (in Muddy Bay) to approximate position latitude 20°16.405'S, longitude 148°43.541'E

SCHEDULE C

- 1. Maritime Safety Queensland;
- 2. Queensland Police Service (Water Police);
- 3. Queensland Boating and Fisheries Patrol;
- 4. Volunteer Marine Rescue;
- 5. Department of Environment and Resource Management (including Queensland Parks and Wildlife Service); and
- 6. Employees and sub-contractors of Meridien AB Pty Ltd; Meridien Airlie Beach Pty Ltd and Riverside Coal Transport Company Pty Ltd.

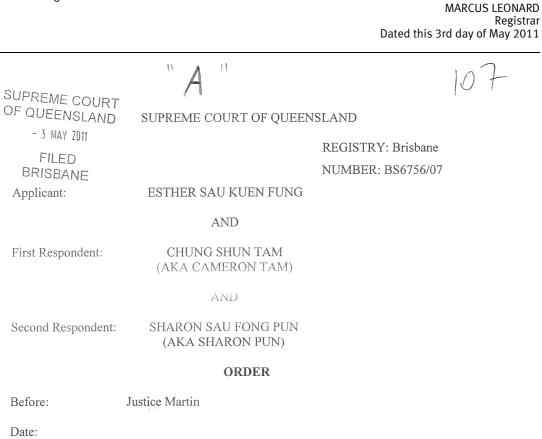
This notice repeals the Notification of Danger to Marine Safety which was published on page 671 of the Queensland Government Gazette, Number 30 on 30 May 2008.

PATRICK QUIRK General Manager Maritime Safety Queensland

Vexatious Proceedings Act 2005

Pursuant to section 9 of the above named Act, it is hereby notified that an order was made under section 6 of the said Act on the fifth day of April 2011 concerning ESTHER SAU KUEN FUNG.

The order is in the terms following and marked "A"



Date:

Hearing date: Delivered on:

27 August 2010 5 April 2011

THE ORDER OF THE COURT IS THAT:

- 1. That Stephen Kenneth Hartwell be appointed as costs assessor to carry out the costs assessment of the following:
- Work carried out between 10 November 2007 to 21 November 2007 pursuant to: a)
 - Davellin Lawyers Tax Invoice dated 27 November 2007; and i. ii.
 - Cost statement issued pursuant to Rule 705 of the Uniform Civil
 - Procedure Rules 1999 Qld dated 20 May 2010; and
 - Supreme Court Order dated 31 October 2007 iii.
- b) Works carried out between 8 March 2010 to 28 April 2010 pursuant to:
 - Davellin Lawyers Tax Invoice dated 22 May 2010; i.
 - Costs Statement issued pursuant to Rule 705 of the Uniform Civil ii.
 - Procedure Rules 1999 Old dated 20 May 2010; and
 - Supreme Court Order dated 28 April 2010 iii.
- 2. Declare that Esther Sau Kuen Fung is a person who has frequently instituted and conducted vexatious proceedings in Australia within the meaning of those terms in s6 of the Vexatious Proceedings Act 2005 (Qld).

ØRDER Filed on Behalf of the Plaintiff

Name: Davellin Lawyers Address:Suite 112, 250 McCullough Street, Sunnybank QLD 4109 Phone No:(07) 3345 0488 Fax No:(07) 3344 2145

- 3. That Esther Sau Kuen Fung be restrained from instituting any proceedings in any Queensland Court (apart from an appeal in this proceeding) against Chung Hung Shun Tam (also known as Cameron Tam) and Sharon Sau Fong Pun (also known as Sharon Pun), without prior leave of a judge of the Trial Division of the Supreme Court of Queensland.
- 4. That all proceedings already instituted by Esther Sau Kuen Fung in any Queensland Court against Chung Hung Shun Tam (also known as Cameron Tam) and Sharon Sau Fong Pun (also known as Sharon Pun) be stayed unless and until leave to proceed is first obtained from a judge of the Trial Division of the Supreme Court of Queensland.

A/-Deputy Registrar:



NOTIFICATION OF APPROVED FORM UNDER THE CHILD PROTECTION ACT 1999

Approval of Forms

1. The following forms have been approved by the Director-General, Department of Communities on 27th April 2011 to take effect from 1st June 2011.

Form Number	Form Heading	Version Number
Form 3 (APA)	Application for Approval (sections 133, 134, 135, 136, 136C)	Version 9

Availability of Forms

2. A copy of the forms may be obtained during office hours free of charge from:

Child Protection Development Level 9, 111 George Street Brisbane QLD 4000 Telephone: 3235 9411 www.childsafety.qld.gov.au

Withdrawal of approval of Forms

3. Approval of the following forms has been withdrawn by the Director-General, Department of Communities, effective from 1st June 2011.

Form Number	Form Heading	Version Number
Form 3 (APA)	Application for Approval (section 133, 134, 135, 136, 136C)	Version 8

NOTIFICATION OF APPROVAL OF FORMS UNDER THE COLLECTIONS ACT 1966

Commencement

1. The following forms were approved by Brian Bauer, Executive Director, Fair Trading Operations, Department of Justice and Attorney-General on 12 April 2011.

Forms approved

2.	Form 2	Certificate of Registration as a Charity
		(V.12 April 2011)
	Form 6A	Certificate of Sanction for an Indefinite Term
		(V.12 April 2011)
	Form 6B	Certificate of Limited Term Sanction for Community
		Purpose Association (V.12 April 2011)
	Form 6C	Certificate of Sanction for a Limited Term
		(V12 April 2011)

Availability of forms

3. These forms are issued by the Department of Justice and Attorney-General and are not available for distribution.

Approval

4. These forms are approved under section 42A of the *Collections Act 1966*.

Brian Bauer Executive Director Fair Trading Operations Department of Justice and Attorney-General

NOTIFICATION OF APPROVED FORMS UNDER THE MINERAL RESOURCES ACT 1989

Commencement

The following form has been approved by the Chief Executive, Mines, Department of Employment, Economic Development and Innovation on 27 April 2011 to take effect from date of gazettal.

Form approved

The following form has been approved:

Form No. Version No.		Form Heading				
FDU 1268	V01 03/11	Mineral Royalty Return				

Availability of form

This form is available from: The Department's website at **www.deedi.qld.gov.au** or

Royalty, Rent and Statistics

Mines Department of Employment, Economic Development and Innovation PO Box 15216 City East Qld 4002

Telephone: (07) 3237 1408

Bernadette Moore Senior Project Officer (Royalty) Mines Department of Employment, Economic Development and Innovation

NOTIFICATION OF APPROVED FORM

1 Reference

This notice may be referred to as the *Transport (Approval of Driver Licensing Forms) Notice 2010*.

2 Approval

3

The following form is approved—

• Form F3714, April 2011 — Infringement Notice Photographic Detection Device Offence

Authorising law

The law under which the form is approved for use is-

• Transport Operations (Road Use Management) Act 1995

4 Availability of form

• The form is available from the Traffic Camera Office, Queensland Police Service, GPO Box 1440 Brisbane, QLD 4001.

SDS

Total supply solutions

Delivering cost effective warehouse, distribution and logistics services to government departments and agencies.

Visit www.sds.qld.gov.au





NOTIFICATION OF SUBORDINATE LEGISLATION

Statutory Instruments Act 1992

Notice is given of the making of the subordinate legislation mentioned in Table 1

TABLE 1

SUBORDINATE LEGISLATION BY NUMBER

- No. Subordinate Legislation Empowering Act
- 47 Sustainable Planning Amendment Regulation (No. 2) 2011 Sustainable Planning Act 2009
- 48 Building and Other Legislation Amendment Regulation (No. 1) 2011 Building Act 1975 Plumbing and Drainage Act 2002
- 49 This number notified in the gazette 5 May 2011
- 50 This number notified in the gazette 5 May 2011
- 51 Aboriginal Land Amendment Regulation (No. 2) 2011 Aboriginal Land Act 1991
- 52 Motor Racing Events Amendment Regulation (No. 1) 2011 Motor Racing Events Act 1990
- 53 State Buildings Protective Security Amendment Regulation (No. 1) 2011 State Buildings Protective Security Act 1983

TABLE 2

SUBORDINATE LEGISLATION BY EMPOWERING ACT

This table shows affected subordinate legislation

Empowering Act Subordinate Legislation	No.
Aboriginal Land Act 1991	
 Aboriginal Land Regulation 1991 amd by Aboriginal Land Amendment Regulation (No. 2) 2011 	
Building Act 1975	
 Building Regulation 2006 amd by Building and Other Legislation Amendment Regulation (No. 1) 2011 	
Motor Racing Events Act 1990	
Motor Racing Events Regulation 2003	
amd by Motor Racing Events Amendment Regulation (No. 1) 2011	
Plumbing and Drainage Act 2002	
Standard Plumbing and Drainage Regulation 2003	
 amd by Building and Other Legislation Amendment Regulation (No. 1) 2011 	
State Buildings Protective Security Act 1983	
State Buildings Protective Security Regulation 2008	
• amd by State Buildings Protective Security Amendment Regulation (No. 1) 2	201153
Sustainable Planning Act 2009	
Sustainable Planning Regulation 2009	
amd by Sustainable Planning Amendment Regulation (No. 2) 2011	

Copies of the subordinate legislation can be purchased by arrangement from— **Queensland Government Services Centre, 33 Charlotte Street, Brisbane Qld 4000** To arrange for subordinate legislation to be sent to the centre for your collection please telephone 131304

Purchase on-line at-<www.bookshop.qld.gov.au>

10

Gaming Machine Act 1991

NOTICE OF APPLICATION FOR A GAMING MACHINE LICENCE

Applicant:	Hewlings Management Pty Ltd As Trustee for the C & J Investment Trust.
Premises:	Royal Hotel Roma.
Premises Address:	99 McDowall Street ROMA QLD 4455

Proposed Gaming Hours:

10:00a.m. to 12:30a.m. - Monday to Sunday.

Number of Gaming Machines Requested:

Community Comment:

Community comment may be filed by a member of the public over the age of 18 who has a proper interest in the locality concerned and is likely to be affected by the grant of this application.

A MEMBER OF THE PUBLIC EITHER INDIVIDUALLY, OR COLLECTIVELY BY A GROUP OF MEMBERS OF THE PUBLIC, MAY MAKE A SUBMISSION TO THE EXECUTIVE DIRECTOR about the reasonable requirements of the public in the locality and in particular to the matters set out in the *Guidelines—Community Impact Statement and Guidelines—Applicants for Gaming Machine (Site) Licences and Increases.*

All comments received will be provided to the Queensland Gaming Commission, however the Commission will give particular weight to the following:

- comments on how the person expects the grant of the application would contribute to, or detract from, a sense of community in the relevant local community area;
- comments on the anticipated effect the grant of the application would have on the social fabric of the local community;
- comments on the effect the grant of the application may have for persons frequenting a place of worship, child care centres, schools and community social services;
- comments on the effect the grant of the application might have on the amenity or character of the locality to which it relates;
- the number of adverse or supportive comments lodged, provided they are specific to gaming and this application in particular.

For further information please refer to the *Guidelines—Making Community Comment.*

Copies of all Guidelines are available on the Office of Liquor and Gaming Regulation web site at **www.olgr.qld.gov.au**

Closing Date for Submissions:

Written submissions should be lodged with:

Office of Liquor and Gaming Regulation Locked Bag 180 CITY EAST QLD 4002

All enquiries should be directed to 3872 0872 or 3872 0843.

COPIES OF SUBMISSIONS WILL BE FORWARDED TO THE APPLICANT

1839

21

7th lune 2011

Gaming Machine Act 1991

NOTICE OF APPLICATION FOR A GAMING MACHINE LICENCE

Applicant.	John Stonhon	O'Prion
Applicant:	John Stephen	o bliell.

Premises Name: Woodchoppers Inn.

Premises Address: 64 Railway Street MUDGEERABA QLD 4213

Proposed Gaming Hours:

10:00a.m. to 12:30a.m. - Monday to Sunday.

Number of Gaming Machines Requested:

Community Comment:

Community comment may be filed by a member of the public over the age of 18 who has a proper interest in the locality concerned and is likely to be affected by the grant of this application.

A MEMBER OF THE PUBLIC EITHER INDIVIDUALLY, OR COLLECTIVELY BY A GROUP OF MEMBERS OF THE PUBLIC, MAY MAKE A SUBMISSION TO THE EXECUTIVE DIRECTOR about the reasonable requirements of the public in the locality and in particular to the matters set out in the *Guidelines—Community Impact Statement and Guidelines—Applicants for Gaming Machine (Site) Licences and Increases.*

All comments received will be provided to the Queensland Gaming Commission, however the Commission will give particular weight to the following:

- comments on how the person expects the grant of the application would contribute to, or detract from, a sense of community in the relevant local community area;
- comments on the anticipated effect the grant of the application would have on the social fabric of the local community;
- comments on the effect the grant of the application may have for persons frequenting a place of worship, child care centres, schools and community social services;
- comments on the effect the grant of the application might have on the amenity or character of the locality to which it relates;
- the number of adverse or supportive comments lodged, provided they are specific to gaming and this application in particular.

For further information please refer to the *Guidelines—Making Community Comment.*

Copies of all Guidelines are available on the Office of Liquor and Gaming Regulation web site at **www.olgr.qld.gov.au**

Closing Date for Submissions:

7th June 2011

Lodging Submissions:

Written submissions should be lodged with:

Office of Liquor and Gaming Regulation Locked Bag 180 CITY EAST QLD 4002

All enquiries should be directed to 3872 0872 or 3872 0843.

COPIES OF SUBMISSIONS WILL BE FORWARDED TO THE APPLICANT

1838

	4	//	ql	40	r	A	С	t.	1	9	9	2		

NOTICE OF APPLICATION FOR VARIATION OF CONDITIONS

Applicant's Name:	Cairns Bed & Bar Pty. Limited as trustee for The Cairns Bed & Bar Unit Trust.
Premises:	Gilligans Backpackers Hotel And Resort, 57-89 Grafton Street, Cairns.
Principal Activity:	Commercial Hotel - sale of liquor for consumption on and off the licensed premises.
Current Trading Hou	<i>'5:</i>
	10:00a.m. to 3:00a.m Sunday to Thursday. 10:00a.m. to 5:00a.m Friday and Saturday.

Proposed Variation of Licence:

To increase noise levels allowed for amplified entertainment and to allow live band in the external deck area after 10pm.

OBJECTIONS TO THIS APPLICATION MAY BE FILED BY A MEMBER OF THE PUBLIC OVER THE AGE OF 18 WHO HAS A PROPER INTEREST IN THE LOCALITY CONCERNED AND IS LIKELY TO BE AFFECTED BY THE GRANT OF THE APPLICATION.

COPIES OF ANY OBJECTIONS OR SUBMISSIONS (INCLUDING OBJECTOR'S DETAILS) WILL BE FORWARDED TO THE APPLICANT AND A CONFERENCE MAY BE HELD.

Grounds for Objection:

- undue offence, annoyance, disturbance or inconvenience to (a) persons who reside, work or do business in the locality concerned, or to persons in, or travelling to or from, an existing or proposed place of public worship, hospital or school;
- (h) harm from alcohol abuse and misuse and associated violence:
- an adverse effect on the health or safety of members of the (c) public;
- an adverse effect on the amenity of the community. (d)

Format of Objections:

Objections must be lodged in writing individually or in petition form and must state the grounds for objection. An objection in the form of a petition must be in a format stipulated in the Act and the principal contact person should discuss the proposed petition with the Licensing Officer listed below. A petition template is able to be downloaded from the Office of Liquor and Gaming Regulation website at www.olgr.qld.gov.au

A MEMBER OF THE PUBLIC MAY MAKE A WRITTEN SUBMISSION

TO THE CHIEF EXECUTIVE REGARDING whether the granting of this application will impact on the community, particularly relating to matters which the chief executive must have regard under Section 116(8) of the Liquor Act 1992.

For further information on what is being proposed by the applicant, please contact Melissa Sinopoli, MacDonnells Law on (07) 4030 0600 or email msinopoli@macdonnells.com.au

Closing Date for Objections or Submissions:

Lodging Objections or Submissions:

Objections and/or Submissions should be lodged with:

Licensing Officer Office of Liquor and Gaming Regulation PO Box 3005 CAIRNS QLD 4870 Telephone: (07) 4048 1172

All objectors will be notified in writing when a decision has been made on the application.

Executive Director, Office of Liquor and Gaming Regulation 1837

Liauor Act 1992 NOTICE OF APPLICATION FOR A LIQUOR LICENCE

Applicant's Name:	Brisbane Community Arts Centre Ltd.			
Premises:	Metro Arts, 109 Edward Street, Brisbane.			
Principal Activity:	Commercial Other Licence (Subsidiary On- Premises) - Provision of cultural, theatrical, art or cinematographic presentations.			

Trading Hours: 10:00a.m. to 12:00a.m. - Monday to Sunday.

OBJECTIONS TO THIS APPLICATION MAY BE FILED BY A MEMBER OF THE PUBLIC OVER THE AGE OF 18 WHO HAS A PROPER INTEREST IN THE LOCALITY CONCERNED AND IS LIKELY TO BE AFFECTED BY THE GRANT OF THE APPLICATION.

COPIES OF ANY OBJECTIONS OR SUBMISSIONS (INCLUDING OBJECTOR'S DETAILS) WILL BE FORWARDED TO THE APPLICANT AND A CONFERENCE MAY BE HELD.

Grounds for Objection:

- (a) undue offence, annoyance, disturbance or inconvenience to persons who reside, work or do business in the locality concerned, or to persons in, or travelling to or from, an existing or proposed place of public worship, hospital or school;
- (b) harm from alcohol abuse and misuse and associated violence;
- an adverse effect on the health or safety of members of the (c) public;
- an adverse effect on the amenity of the community. (d)

Format of Objections:

Objections must be lodged in writing individually or in petition form and must state the grounds for objection. An objection in the form of a petition must be in a format stipulated in the Act and the principal contact person should discuss the proposed petition with the Licensing Officer listed below. A petition template is able to be downloaded from the Office of Liquor and Gaming Regulation website at www.olgr.qld.gov.au

A MEMBER OF THE PUBLIC MAY MAKE A WRITTEN SUBMISSION

TO THE CHIEF EXECUTIVE REGARDING whether the granting of this application will impact on the community, particularly relating to matters which the chief executive must have regard under Section 116(8) of the Liquor Act 1992.

For further information on what is being proposed by the applicant, please contact Peter Kleineberg on 0418 199 142 or email p.r.kleineberg@gmail.com

Closing Date for Objections or Submissions: 8th June 2011

Lodging Objections or Submissions:

Objections and/or Submissions should be lodged with:

Licensing Officer Office of Liquor and Gaming Regulation Locked Bag 180 CITY EAST QLD 4002 Telephone: (07) 3224 7131

All objectors will be notified in writing when a decision has been made on the application.

Executive Director, Office of Liquor and Gaming Regulation 1840

Partnership Act 1891


NOTICE OF DISSOLUTION OF PARTNERSHIP

Notice is hereby given that the partnership heretofore subsisting between FAMIDALA PTY LTD ACN 009 961 184 ATF THE MYERS FAMILY TRUST and LAMBOWL PTY LTD ACN 010 816 636 AS TRUSTEE FOR THE GOLLEDGE FAMILY TRUST trading as PETRIE DENTAL CENTRE has been dissolved as from close of business on fourth May 2011 by Notice of Dissolution served by Lindsay James Myers, Director, who by such notice has retired as from close of business on the fourth day of May 2011.

The retiring partner, FAMIDALA PTY LTD ACN 009 961 184 ATF THE MYERS FAMILY TRUST shall not be responsible for any debts incurred by the said business, PETRIE DENTAL CENTRE after the said date, fourth day of May 2011.

Dated this 4th day of May, 2011.

1841



3 June 2011

CONTENTS

(Gazettes No. 108-109—pp. 723-725 & 1-7—pp. 1-43) Page
APPOINTMENTS
NOTICES / BYLAWS / DECLARATIONS / STATUTES
Land Court Act Motor Racing Events Act Dublic Couries Act
Public Service Act State Development and Public Works Organisation Act Transport Operations (Marine Safety) Act Vexatious Proceedings Act
NOTIFICATION OF FORMS
NOTIFICATION OF SUBORDINATE LEGISLATION
ADVERTISEMENTS41-42 Gaming Machine Act Liquor Act Partnership Act
Bills Assented toNIL THIS WEEK
Extraordinary Gazette (Other)723
Extraordinary Gazette (Premier and Cabinet)725
Extraordinary Gazette (Other)1
Extraordinary Gazette (Premier and Cabinet)3
Extraordinary Gazette (Other)
Environment and Resource Management Gazette7-17
Transport and Main Roads Gazette19-20
Local Government Gazette
General Gazette

© The State of Queensland (SDS Publications) 2011 Copyright protects this publication. Except for purposes permitted by the Copyright Act, reproduction by whatever means is prohibited without the prior written permission of SDS Publications. Inquiries should be addressed to SDS Publications, Gazette Advertising, PO Box 5506, Brendale QLD 4500.